

98°15'00"

FLOOD HAZARD INFORMATION

SEE FIS REPORT FOR DETAILED LEGEND AND INDEX MAP FOR FIRM PANEL LAYOUT THE INFORMATION DEPICTED ON THIS MAP AND SUPPORTING DOCUMENTATION ARE ALSO AVAILABLE IN DIGITAL FORMAT AT HTTP://MSC.FEMA.GOV

	//		the current FIRM Index. These ma
SPECIAL FLOOD		Without Base Flood Elevation (BFE) Zone A,V, A99 With BFE or Depth Zone AE, AO, AH, VE, AR Regulatory Floodway	above. For community and countywide ma To determine if flood insurance is a Flood Insurance Program at 1-800-
HAZARD AREAS		Regulatory Hoodway	Base map information shown on th CAPCOG dated 2014 and 2016.
		0.2% Annual Chance Flood Hazard, Areas of 1% annual chance flood with average depth less than one foot or with drainage areas of less than one square mile <i>Zone X</i> Future Conditions 1% Annual Chance Flood Hazard <i>Zone X</i>	
		Area with Reduced Flood Risk due to Levee	
OTHER AREAS OF		See Notes. Zone X	
FLOOD HAZARD		Area with Flood Risk due to Levee Zone D	
OTHER	NO SCREEN	Area of Minimal Flood Hazard Zone X	
AREAS		Area of Undetermined Flood Hazard Zone D	
GENERAL STRUCTURES		Channel, Culvert, or Storm Sewer Levee, Dike, or Floodwall	
	E 18.2 17.5	Cross Sections with 1% Annual Chance Water Surface Elevation	
	8	Coastal Transect	
		Coastal Transect Baseline	
		Profile Baseline	
	~~~ 513 ~~~~	Hydrographic Feature Base Flood Elevation Line (BFE)	
		Limit of Study	
OTHER FEATURES		Jurisdiction Boundary	
	I		

## NOTES TO USERS

For information and questions about this Flood Insurance Rate Map (FIRM), available products associated with this FIRM, including historic versions, the current map date for each FIRM panel, how to order products, or the National Flood Insurance Program (NFIP) in general, please call the FEMA Map Information eXchange at 1-877-FEMA-MAP (1-877-336-2627) or visit the FEMA Flood Map Service Center website at http://msc.fema.gov. Available products may include previously issued Letters of Map Change, a Flood Insurance Study Report, and/or digital versions of this map. Many of these products can be ordered or obtained directly from the website. digital versions of this map. Many of these products can be ordered or obtained directly from the website.

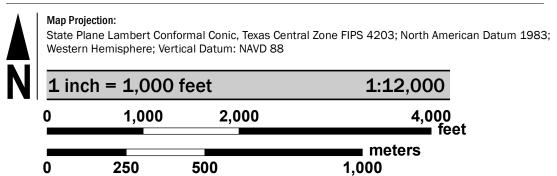
Communities annexing land on adjacent FIRM panels must obtain a current copy of the adjacent panel as well as may be ordered directly from the Flood Map Service Center at the number listed

nap dates refer to the Flood Insurance Study Report for this jurisdiction.

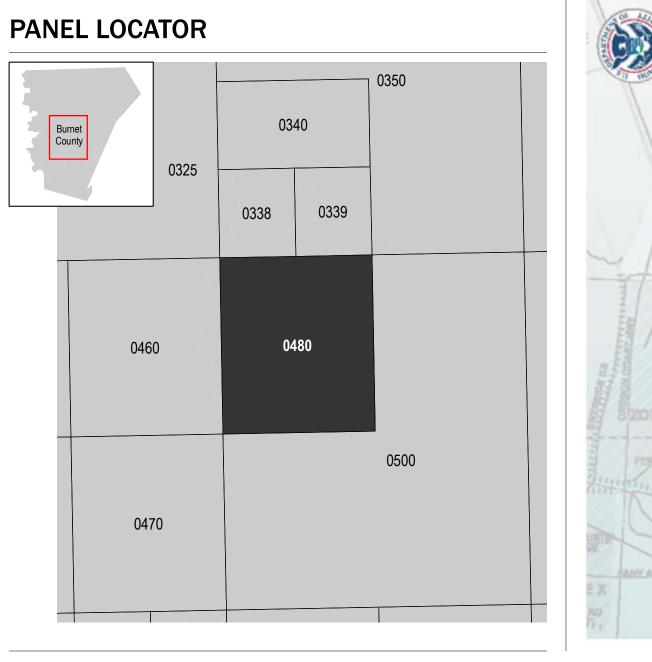
available in this community, contact your Insurance agent or call the National 00-638-6620.

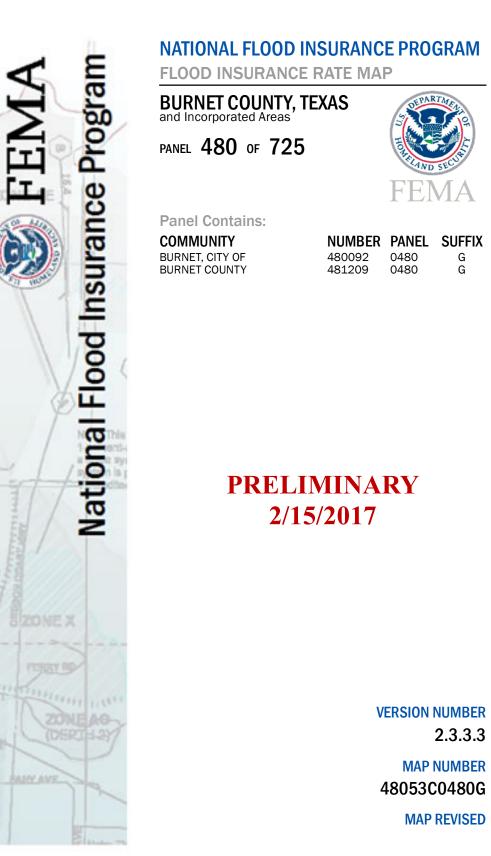
n this FIRM was derived from digital data obtained from NFHL dated 2014, and

## SCALE









G

G