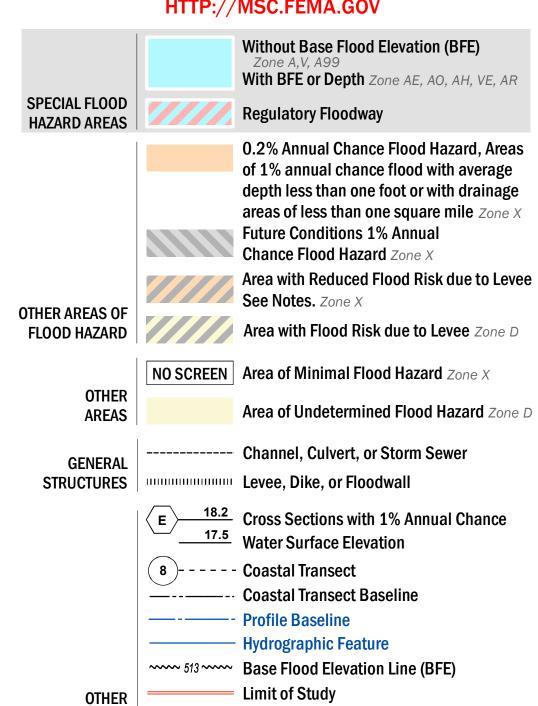




DOCUMENTATION ARE ALSO AVAILABLE IN DIGITAL FORMAT AT HTTP://MSC.FEMA.GOV



Jurisdiction Boundary

FEATURES

For information and questions about this Flood Insurance Rate Map (FIRM), available products associated with this FIRM, including historic versions, the current map date for each FIRM panel, how to order products, or the National Flood Insurance Program (NFIP) in general, please call the FEMA Map Information eXchange at 1-877-FEMA-MAP (1-877-336-2627) or visit the FEMA Flood Map Service Center website at http://msc.fema.gov. Available products may include previously issued Letters of Map Change, a Flood Insurance Study Report, and/or digital versions of this map. Many of these products can be ordered or obtained directly from the website.

Communities annexing land on adjacent FIRM panels must obtain a current copy of the adjacent panel as well as

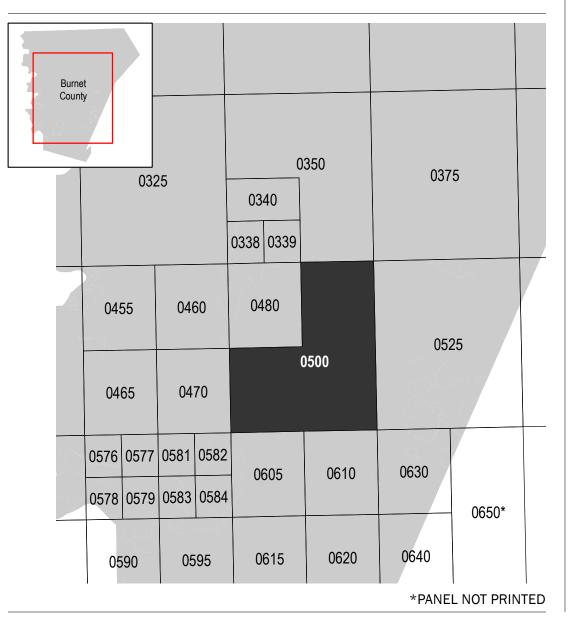
the current FIRM Index. These may be ordered directly from the Flood Map Service Center at the number listed For community and countywide map dates refer to the Flood Insurance Study Report for this jurisdiction.

To determine if flood insurance is available in this community, contact your Insurance agent or call the National

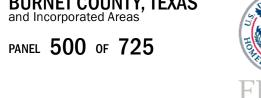
Flood Insurance Program at 1-800-638-6620. Base map information shown on this FIRM was derived from digital data obtained from NFHL dated 2014, and CAPCOG dated 2014 and 2016. 1 inch = 2,000 feet1:24,000

8,000 feet 2,000 4,000 meters 1,000 2,000

PANEL LOCATOR



BURNET COUNTY, TEXAS and Incorporated Areas



Panel Contains: COMMUNITY BURNET COUNTY BURNET, CITY OF

NUMBER PANEL SUFFIX 481209 480092

PRELIMINARY 2/15/2017

> **VERSION NUMBER** 2.3.3.3 **MAP NUMBER** 48053C0500G MAP REVISED