2023H STREET REHAB OVERLAY

RFP: 2023-013

PID: CIPTR-2023H

OF BURNET. 1883 1883 1883 INTERPRETATION OF THE COLUMN TO SAME CAPITAL OF THE CAPITAL OF THE

PROJECT PROJECT

NOTES

1. CONTRACTOR SHALL VISIT THE SITE TO BECOME ACQUAINTED WITH THE PROJECT AND ITS LIMITS PRIOR TO BIDDING.

2. CONTRACTOR SHALL NOTIFY THE CITY 48 HOURS PRIOR TO BEGINNING CONSTRUCTION.

3. ALL PAVING INSTALLATIONS SHALL BE SUBJECT TO CITY INSPECTION PRIOR TO THEIR BACKFILL. NO HMAC SHALL BE LAID PRIOR TO CITY INSPECTION.

4. CONTRACTOR SHALL MARK WITH PAINT LIMITS OF STREET REHAB FOR REVIEW & APPROVAL PRIOR TO CITY INSPECTION.

5. ALL CONSTRUCTION ACTIVITIES SHALL BE DONE IN ACCORDANCE TO THE CITY OF BURNET TECHNICAL STANDARD MANUAL AND DETAILS.

6. CONSTRUCTION SHALL COMPLY WITH ALL OSHA SAFETY REGULATIONS AND ADDITIONAL MEASURES AS DIRECTED BY THE CITY.

7. WHERE PAVEMENT IS TO BE CUT, THE EXIST. ASPH PVMT SHALL BE SAWCUT, REMOVED, AND REPAVED. ANY ADDITIONAL PVMT DAMAGE CAUSED OUTSIDE SAWCUT LINE AS A RESULT OF CONSTRUCTION ACTIVITIES, SHALL BE SAWCUT, REMOVED, AND REPAVED.

8. REFER TO SPECIFICATIONS AND DETAILS FOR ADDITIONAL NOTES AND INSTRUCTIONS.

9. CONTRACTOR SHALL MAINTAIN TRAFFIC FLOW AT ALL TIMES, VIA FLAGMEN, GUIDE VEHICLES, OR OTHER MEANS AS APPROVED BY THE CITY.

10. CONTRACTOR SHALL PRESENT A TRAFFIC CONTROL PLAN TO THE CITY PRIOR TO CONSTRUCTION.

11. CONTRACTOR SHALL INSTALL VALVE RISERS AND MANHOLE RISERS. THE CITY SHALL SUPPLY THE RISERS MATERIAL, CONTRACTOR TO PERFORM INSTALL DURING PAVING OPERATION.

12. CONTRACTOR SHALL USE A PLATE COMPACTOR TO COMPACTED TAPERED EDGE ON DESIGNATED ROADS.

13. SEE ADDITIONAL NOTES AND DETAILS ON KEY MAP.

SHEET INDEX

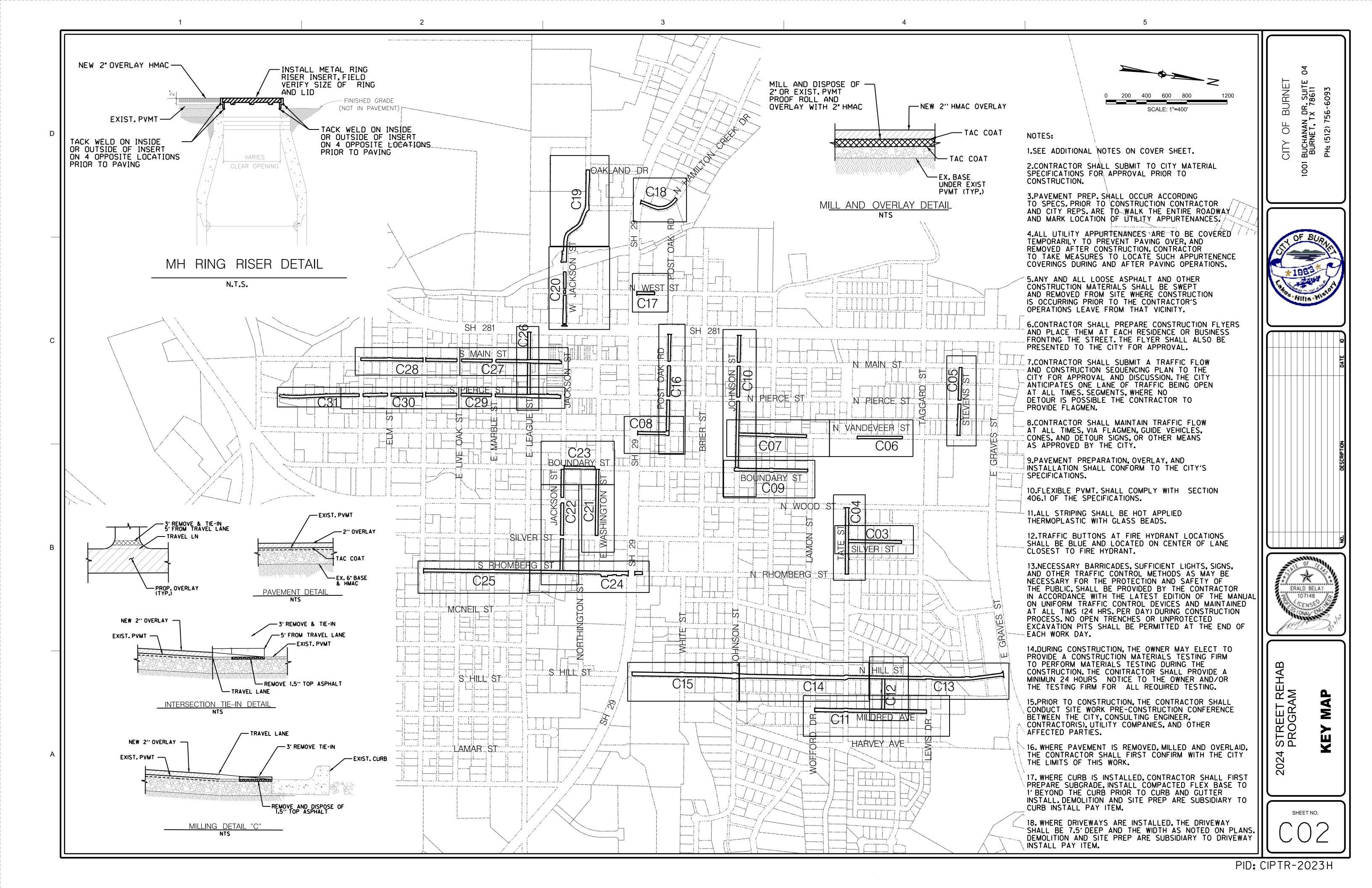
COVER SHEET KEY MAP NORTH SILVER STREET TATE STREET STEVENS STREET NORTH VANDEVEER STREET (1 OF 3) NORTH VANDEVEER STREET (2 OF 3) NORTH VANDEVEER STREET (3 OF 3) NORTH BOUNDARY STREET EAST JOHNSON STREET MILDRED AVENUE DOGEN LANE NORTH HILL STREET (1 OF 3) NORTH HILL STREET (2 OF 3) NORTH HILL STREET (3 OF 3) EAST POST OAK ROAD NORTH WEST STREET NORTH HAMILTON CREEK DRIVE WEST JACKSON STREET (1 OF 2) WEST JACKSON STREET (2 OF 2) EAST WASHINGTON STREET EAST JACKSON STREET SOUTH BOUNDARY STREET SOUTH RHOMBERG ST (1 OF 2) SOUTH RHOMBERG ST (2 OF 2) EAST LEAGUE ST SOUTH MAIN ST (1 OF 2) SOUTH MAIN ST (2 OF 2) SOUTH PIERCE STREET (1 OF 3) SOUTH PIERCE STREET (2 OF 3) SOUTH PIERCE STREET (3 OF 3) PAVING DETAILS

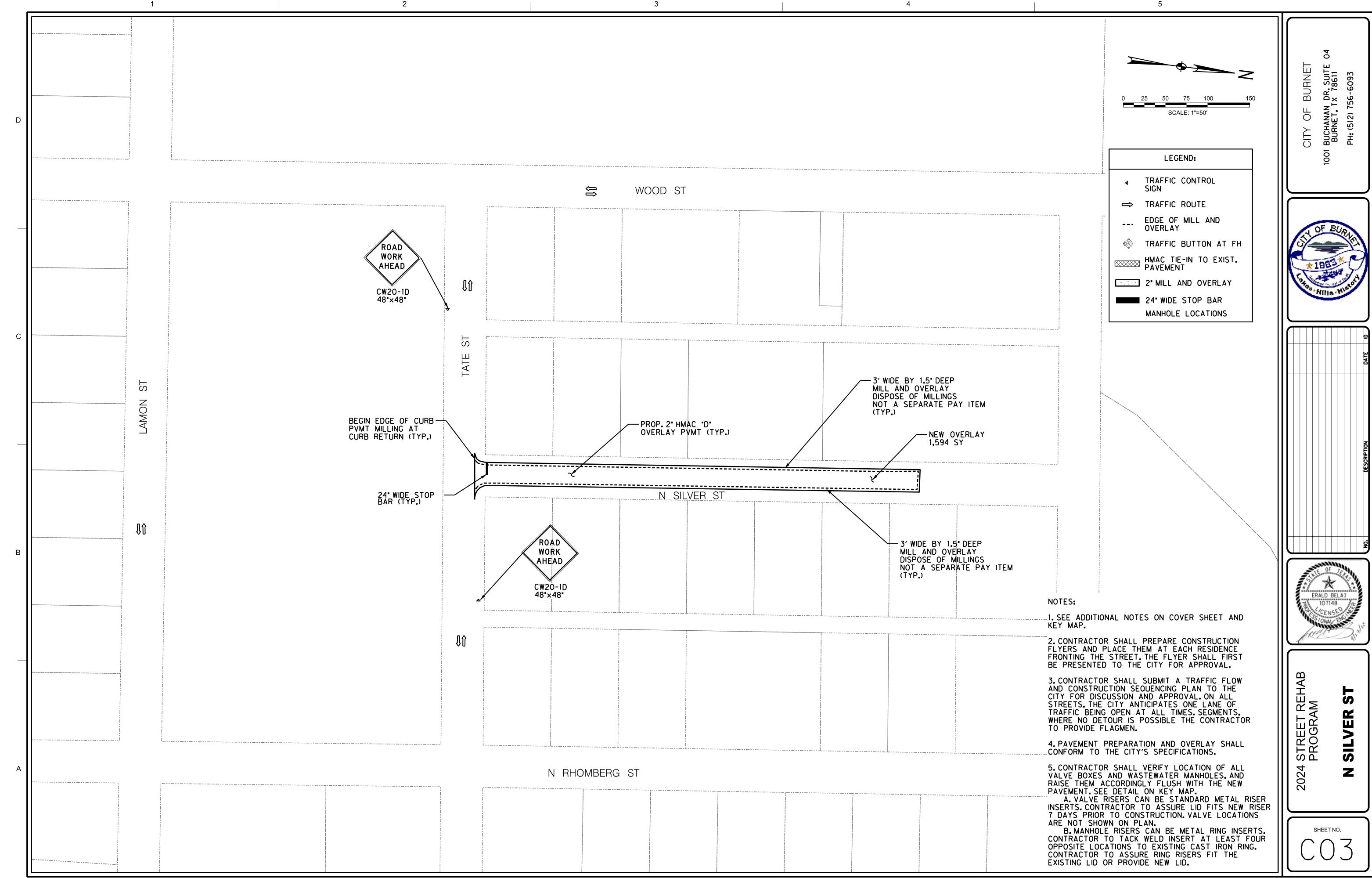
TCP DETAILS TCP(1-2)-18

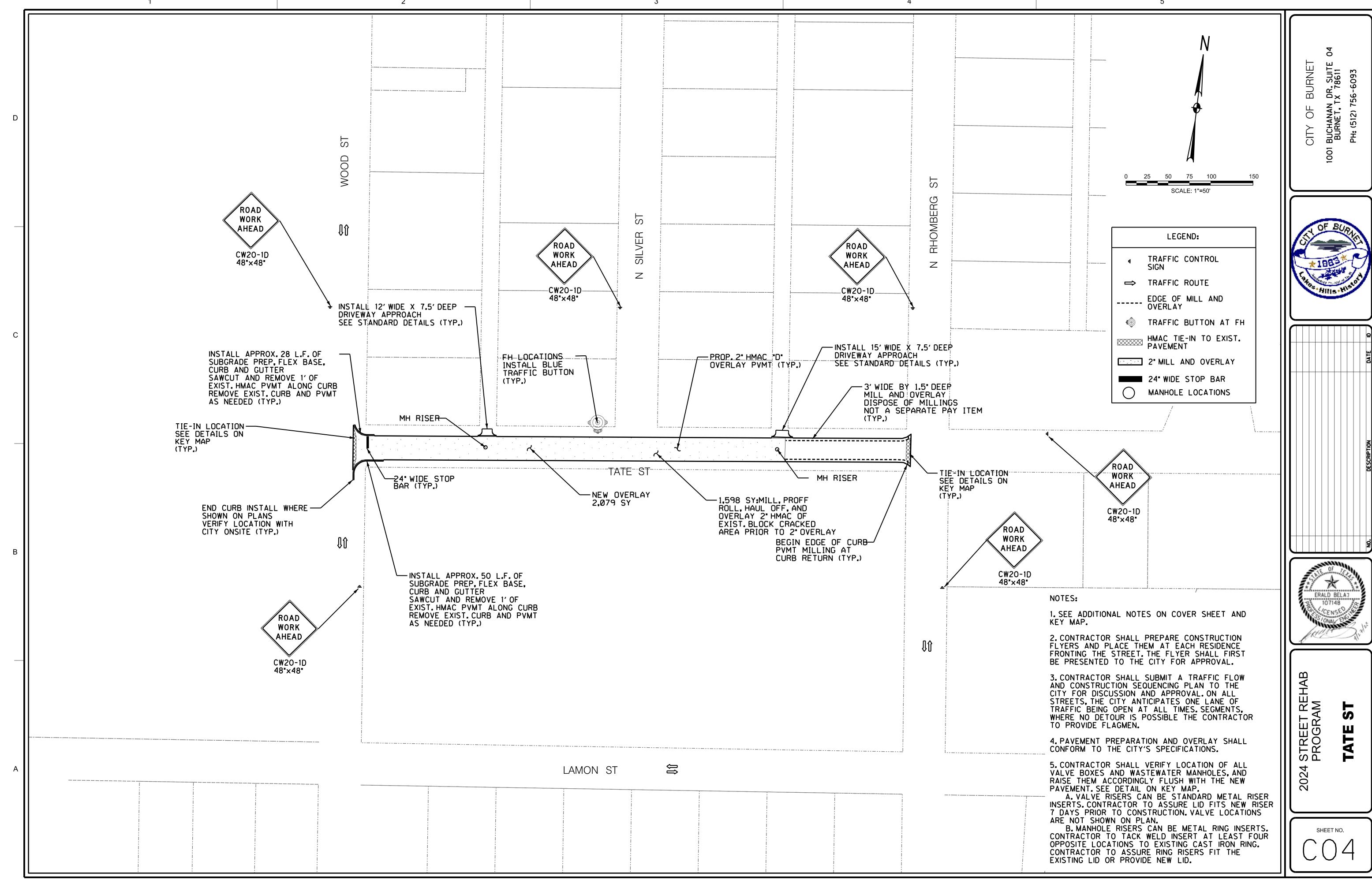
TOPOGRAPHIC SURVEY: DRAWINGS AND DESIGN ARE BASED ON GRID SYSTEM CT× NAD 83

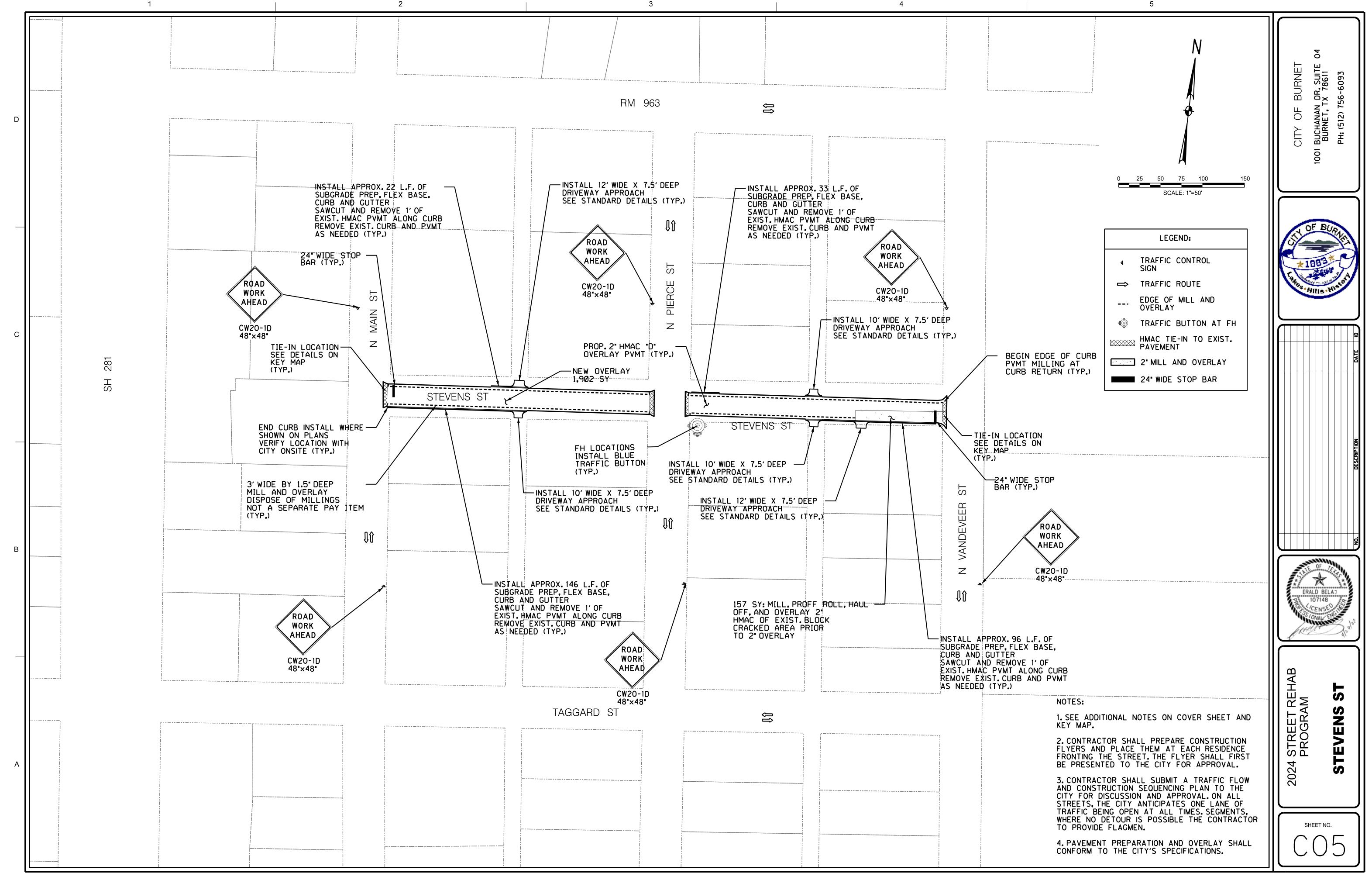


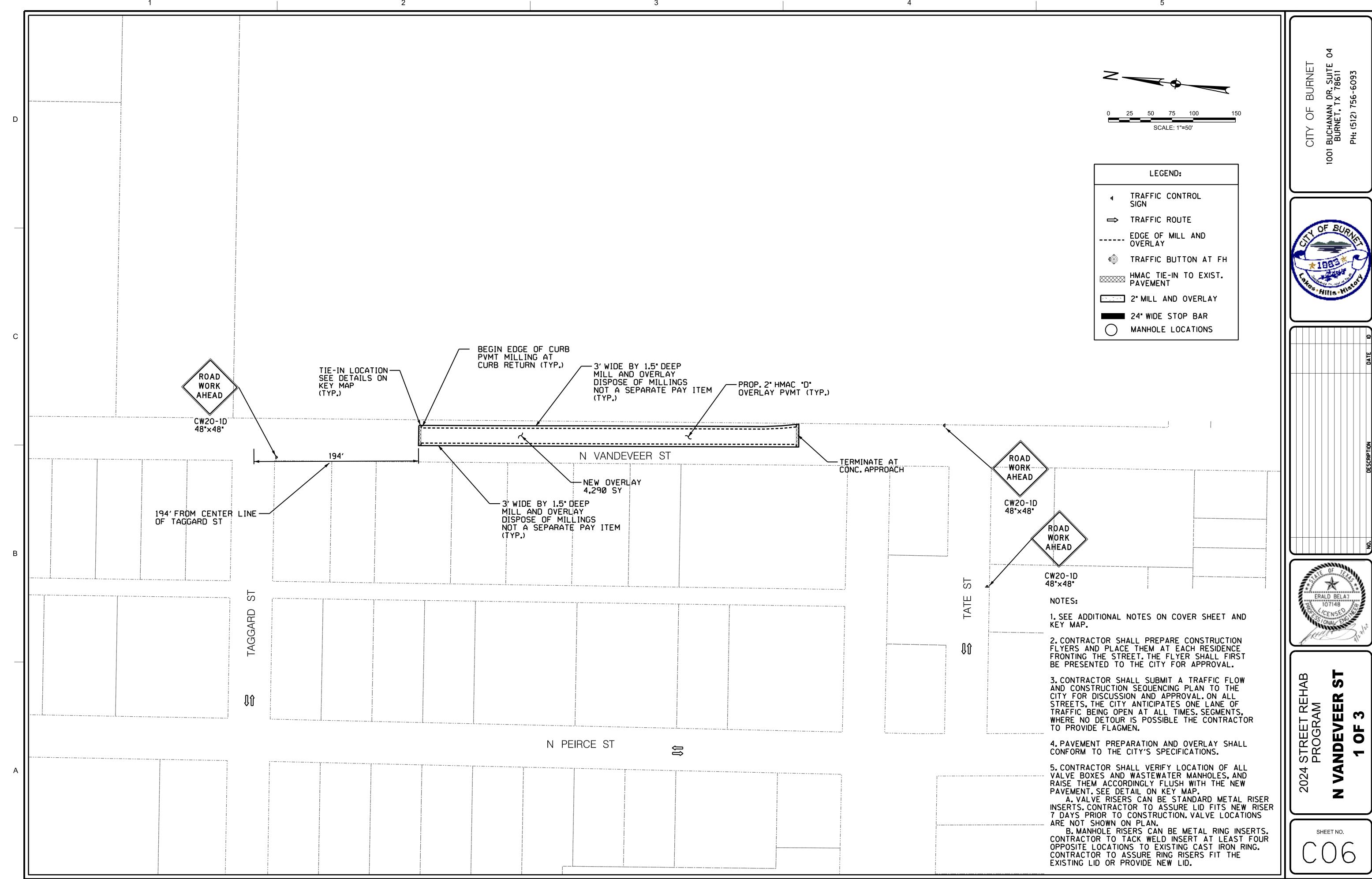
LOCATION MAP



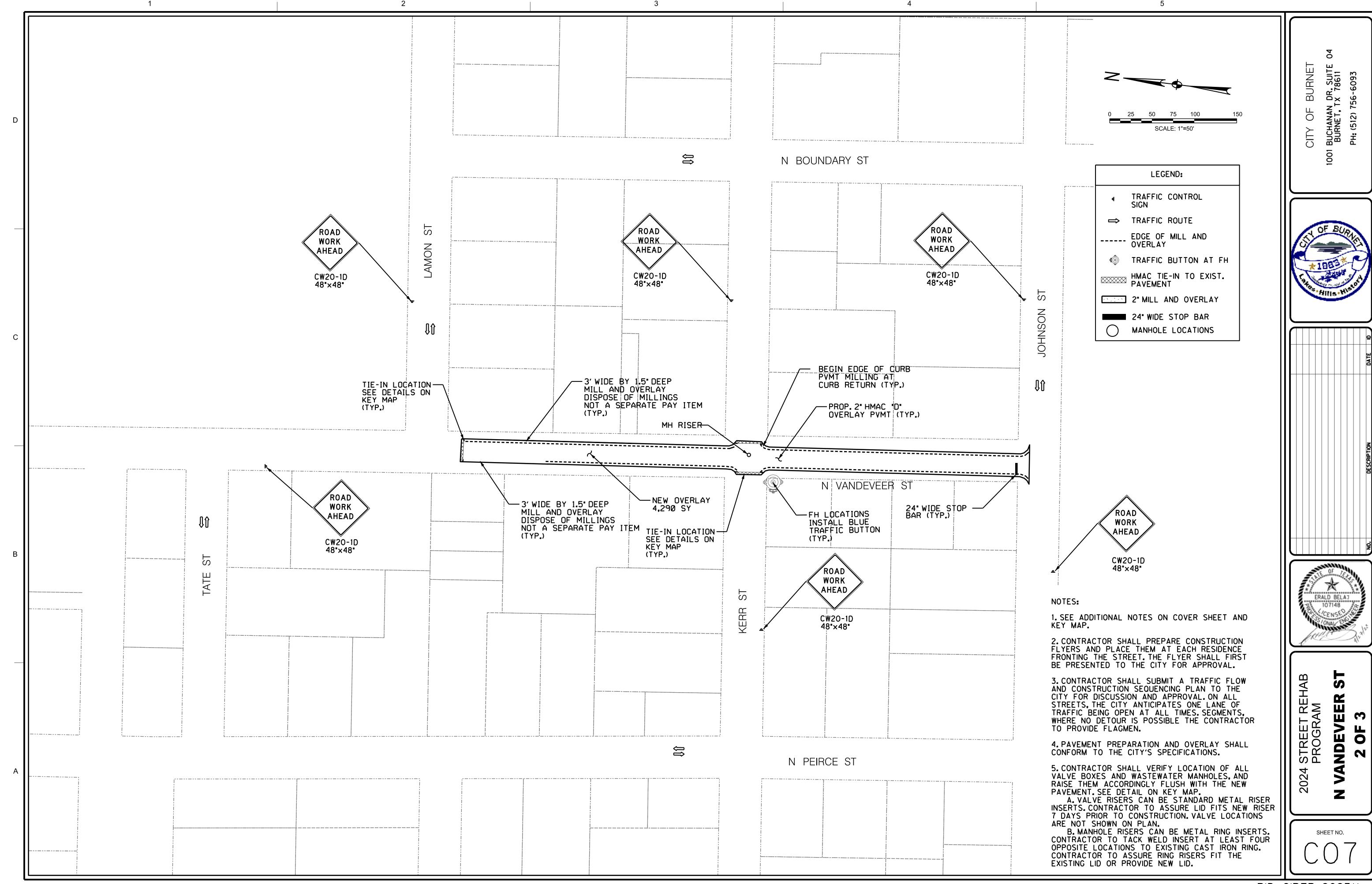


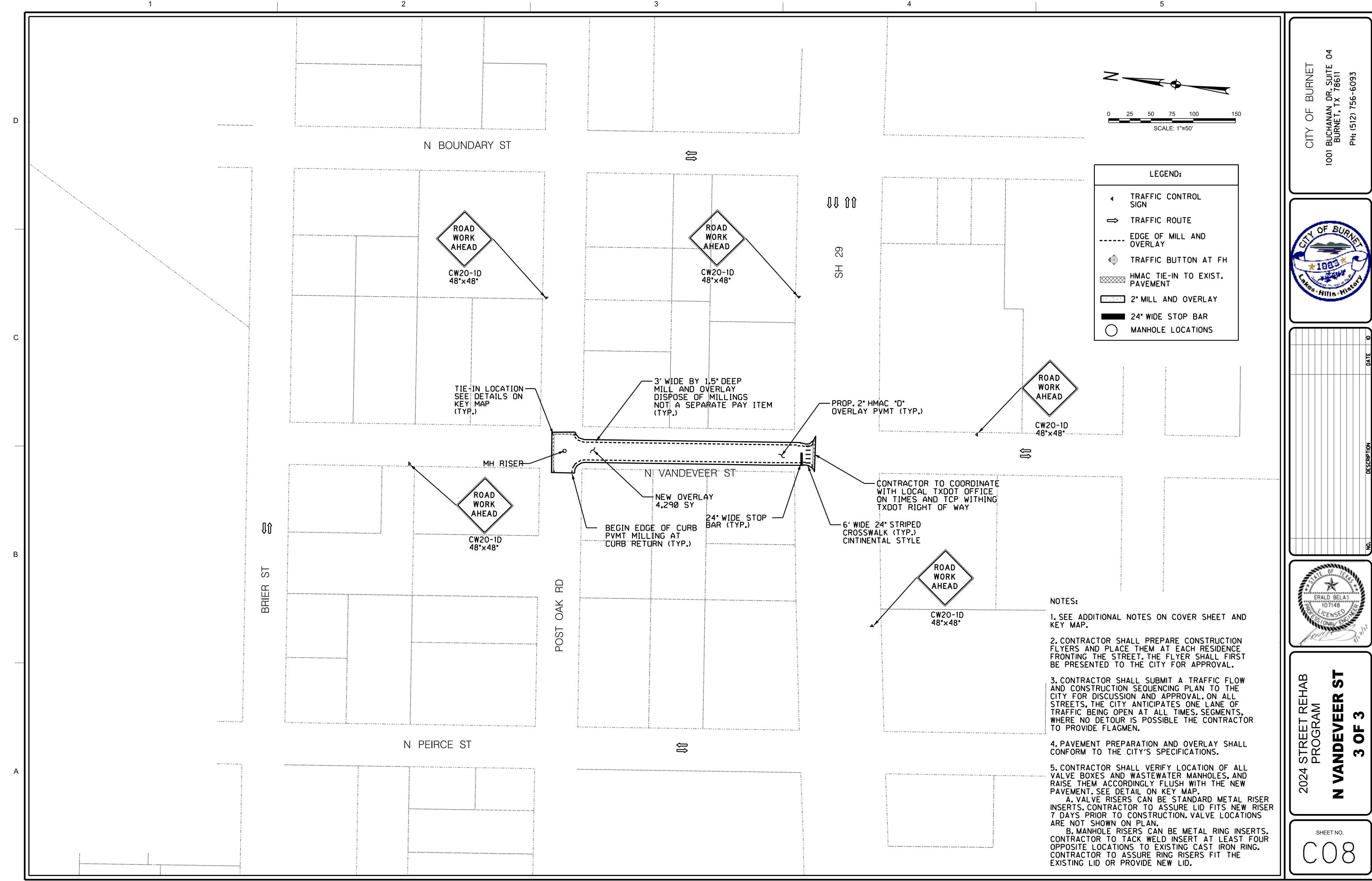


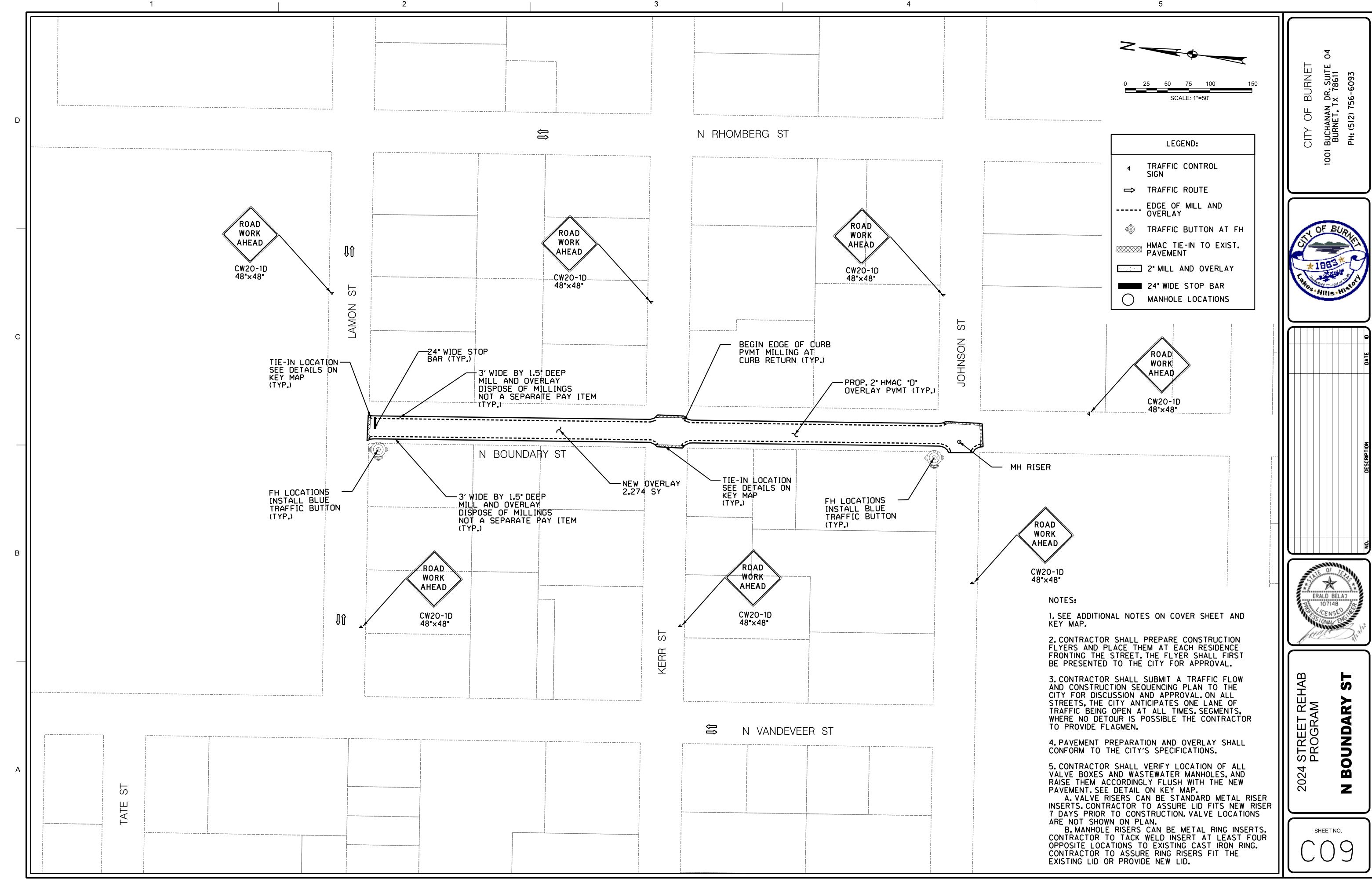


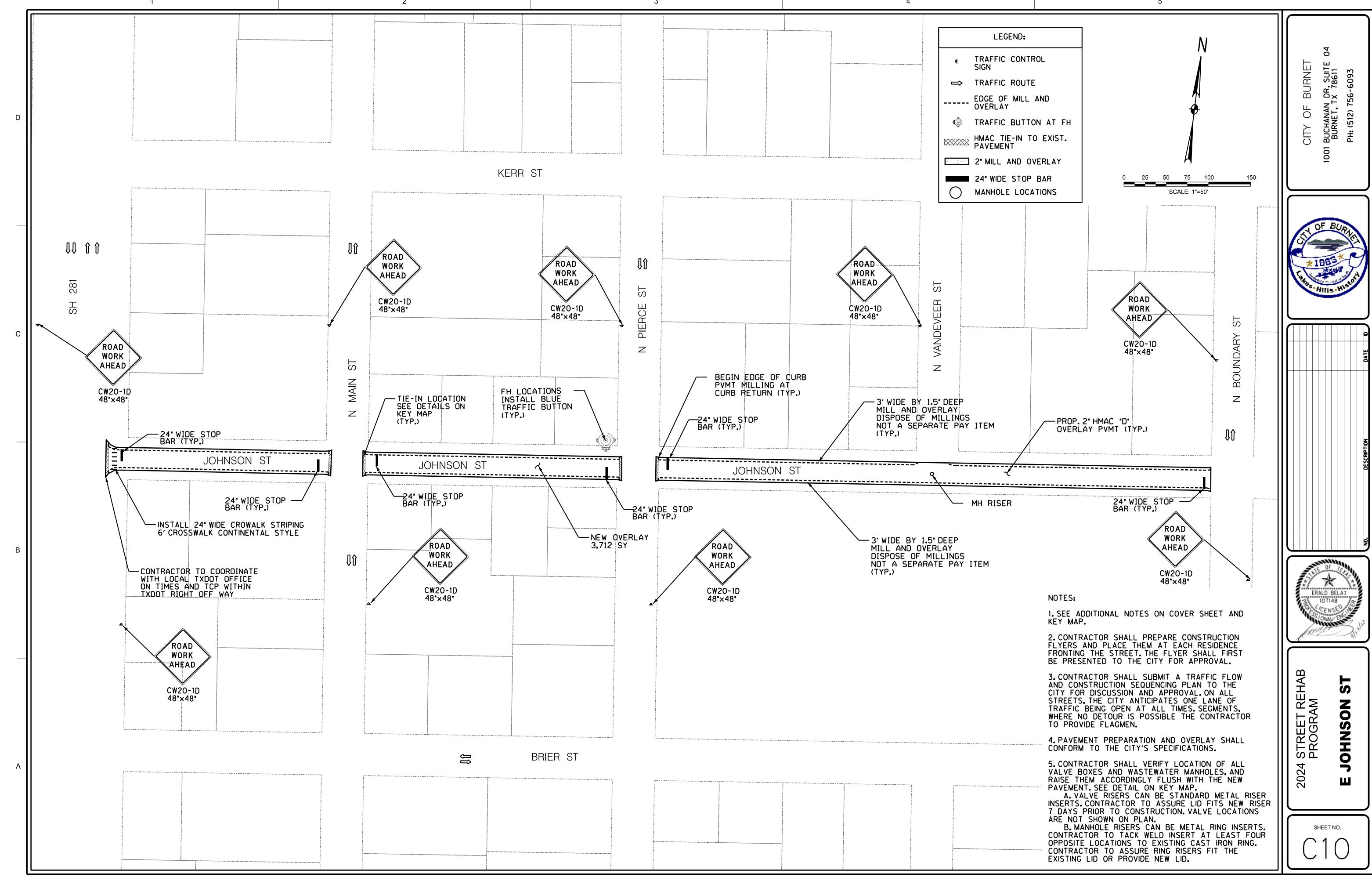


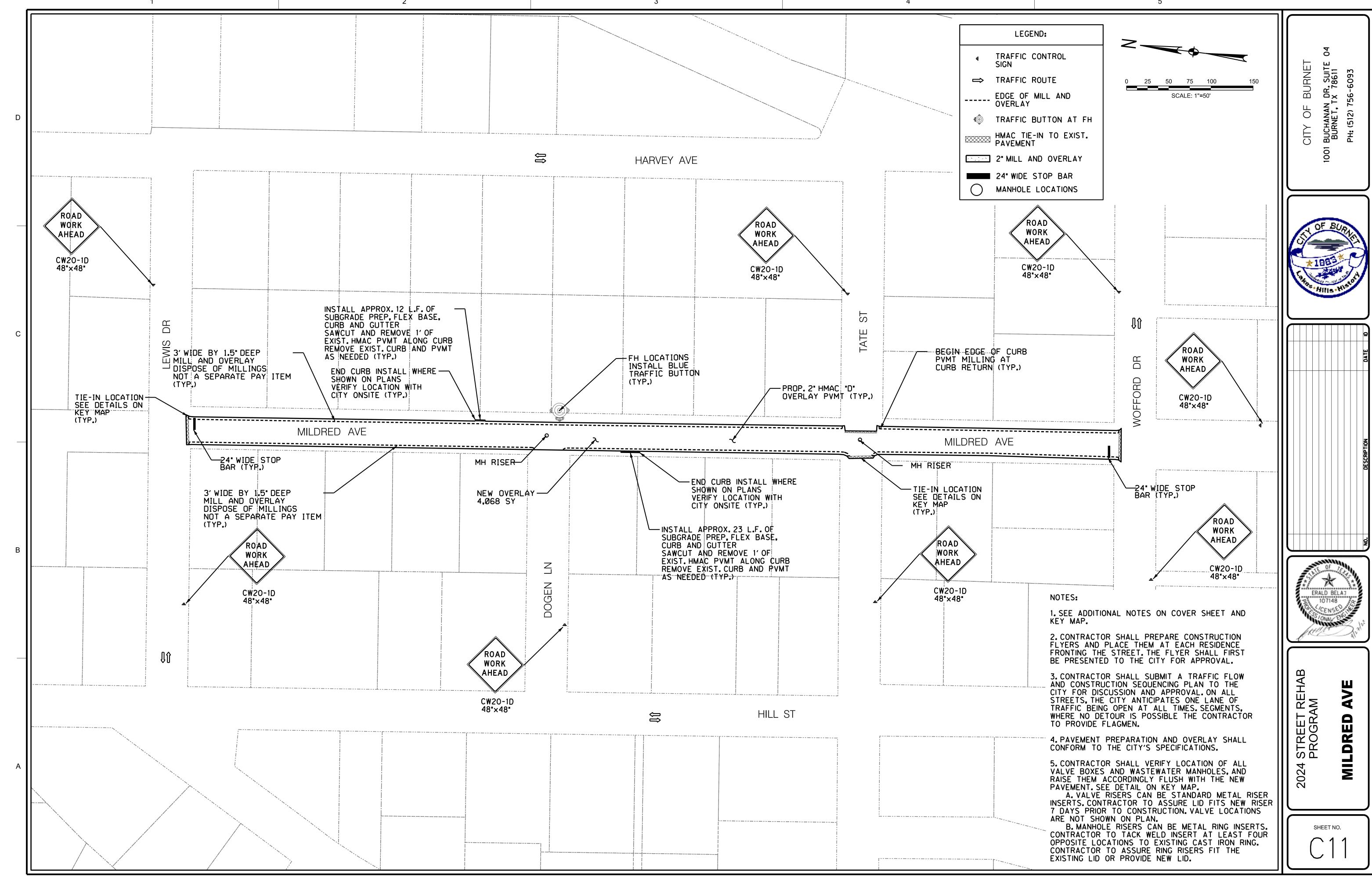
PID: CIPTR-2023H

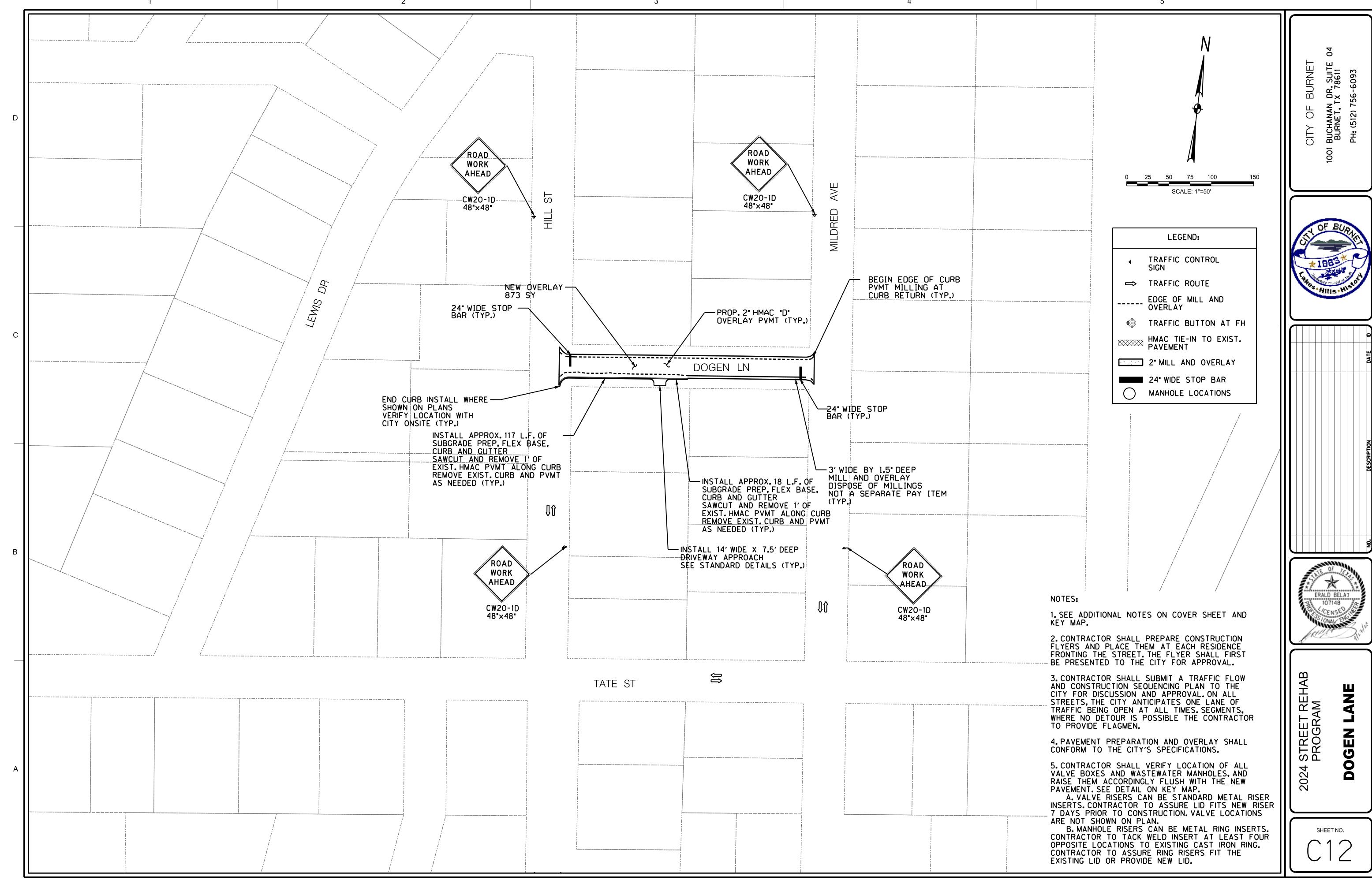


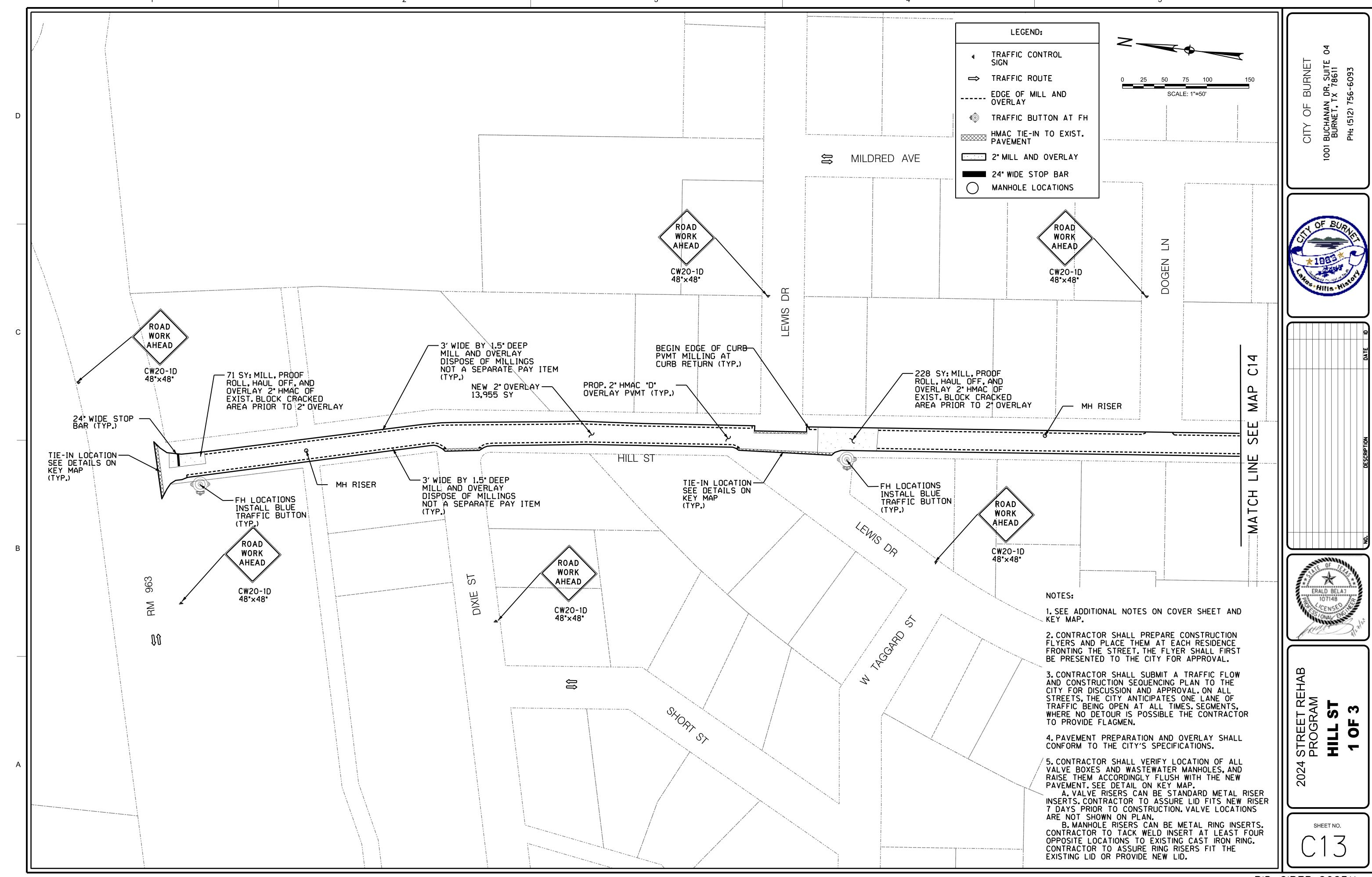


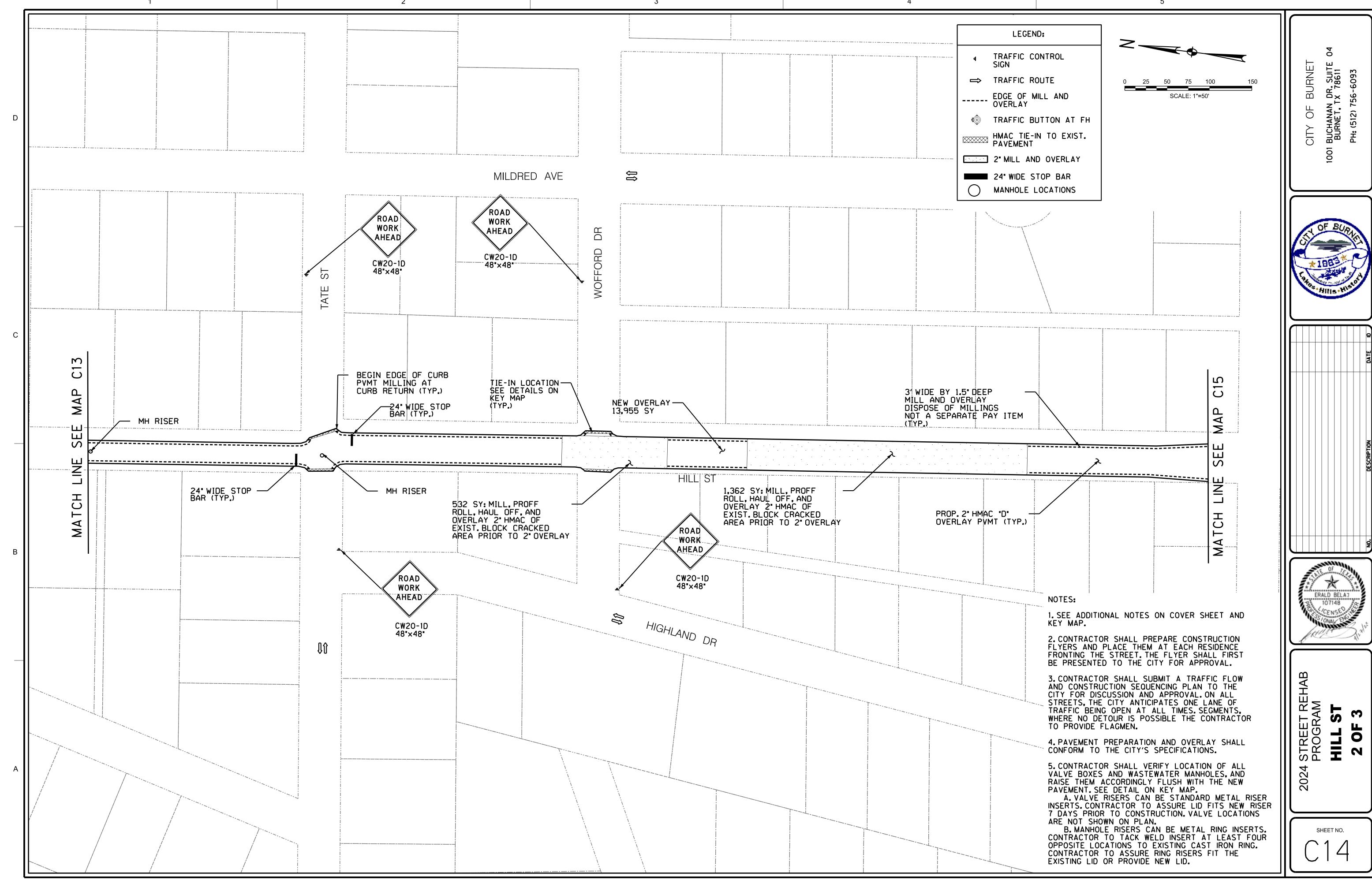


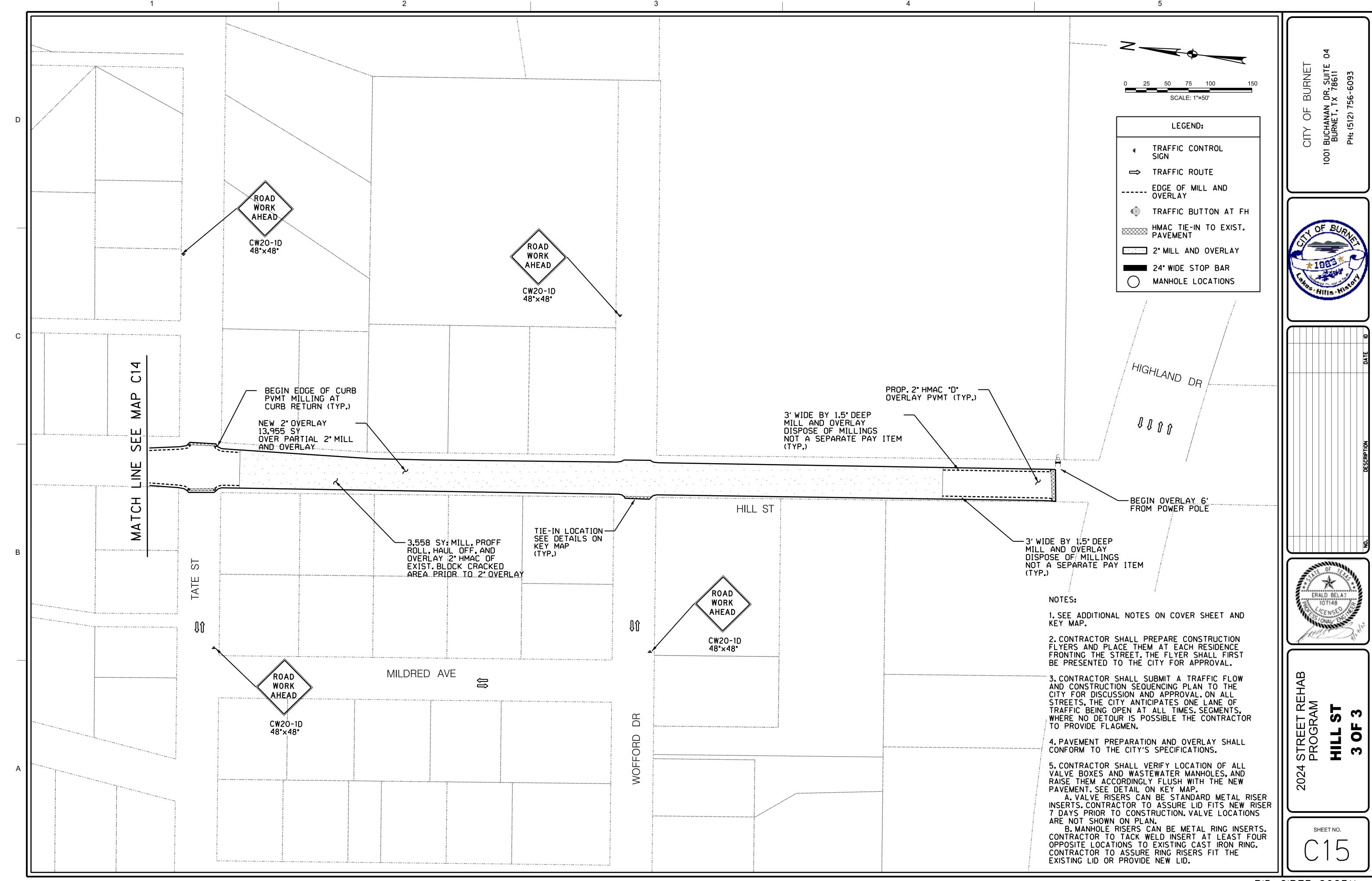


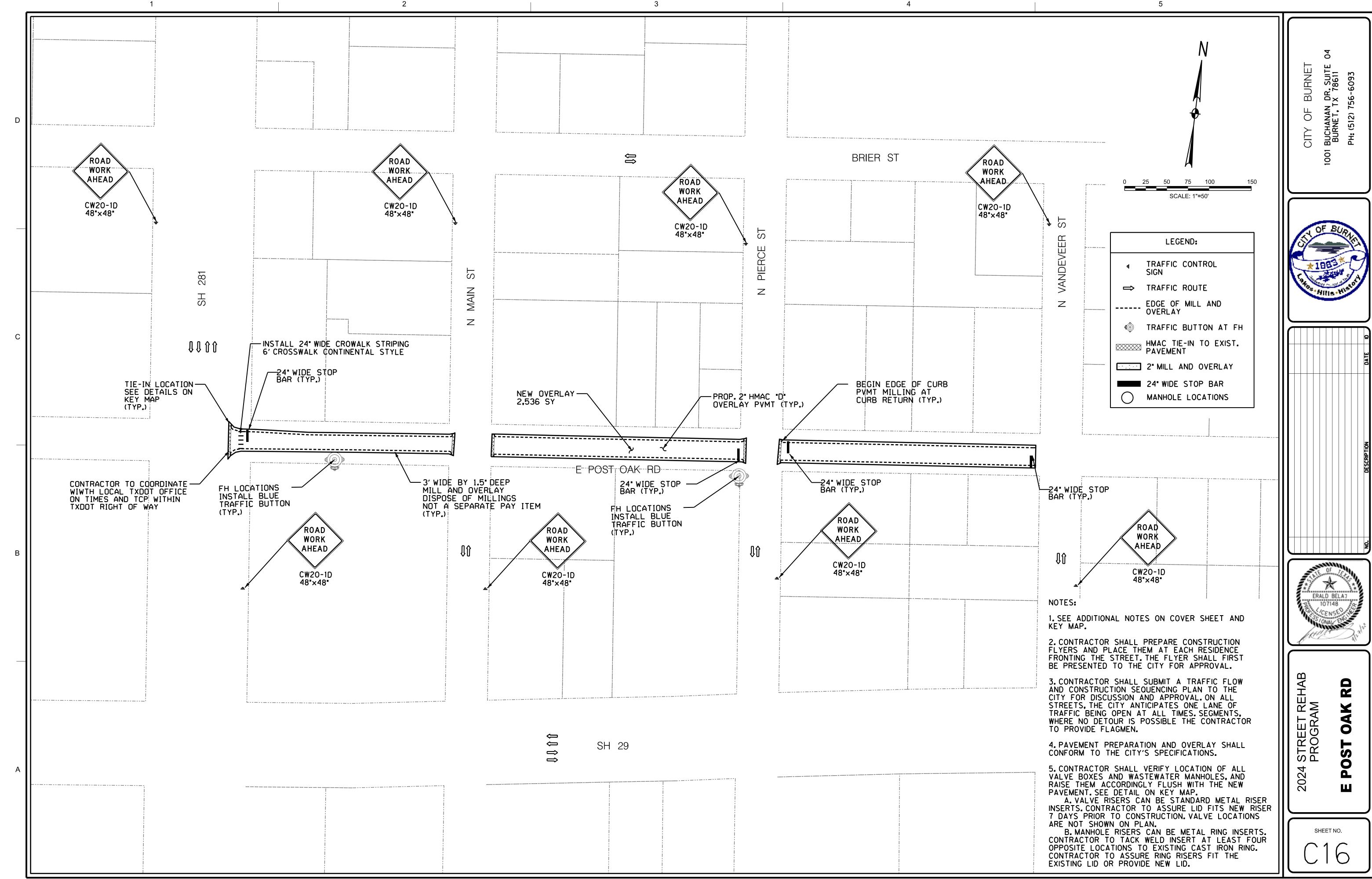


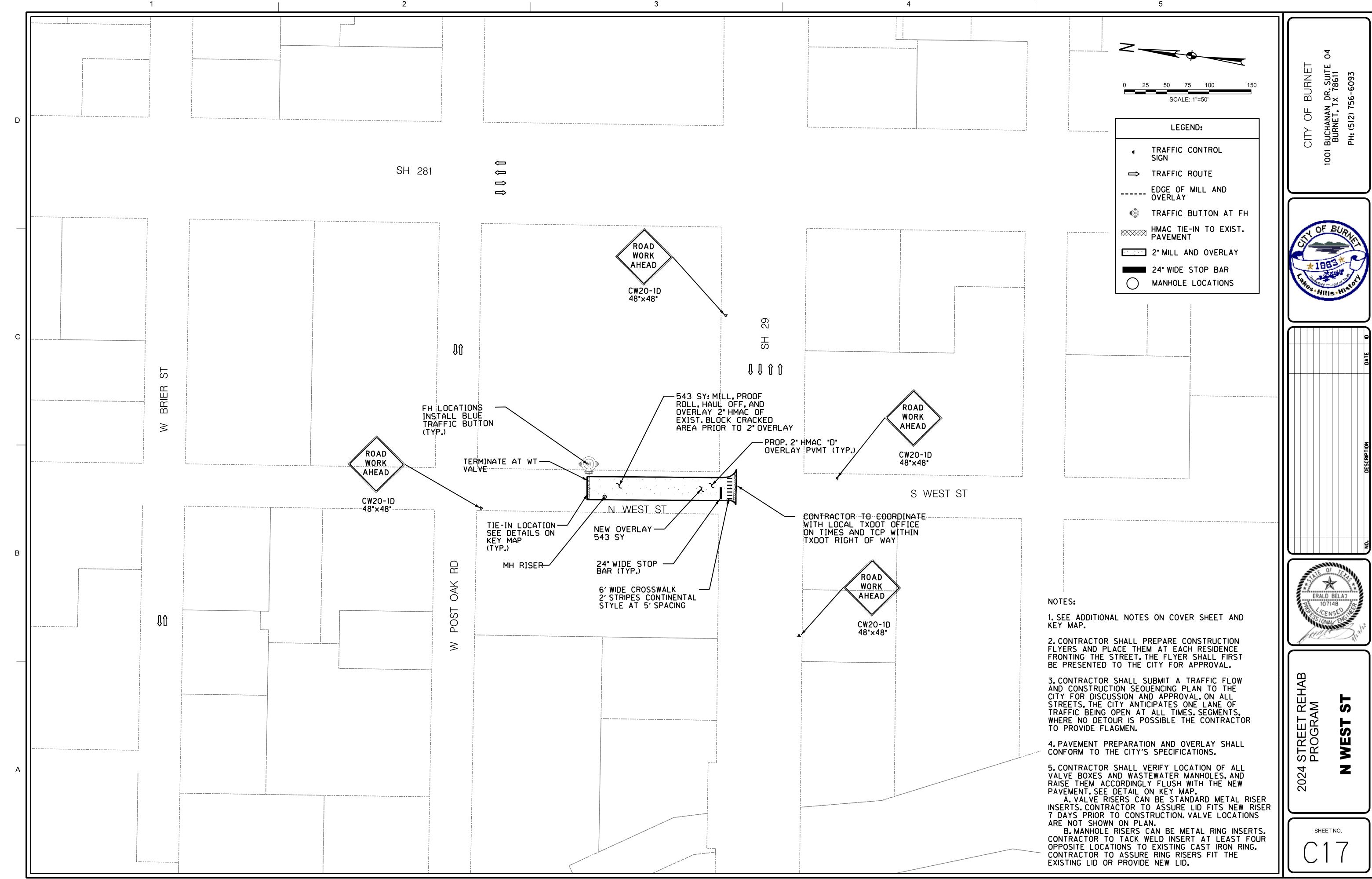


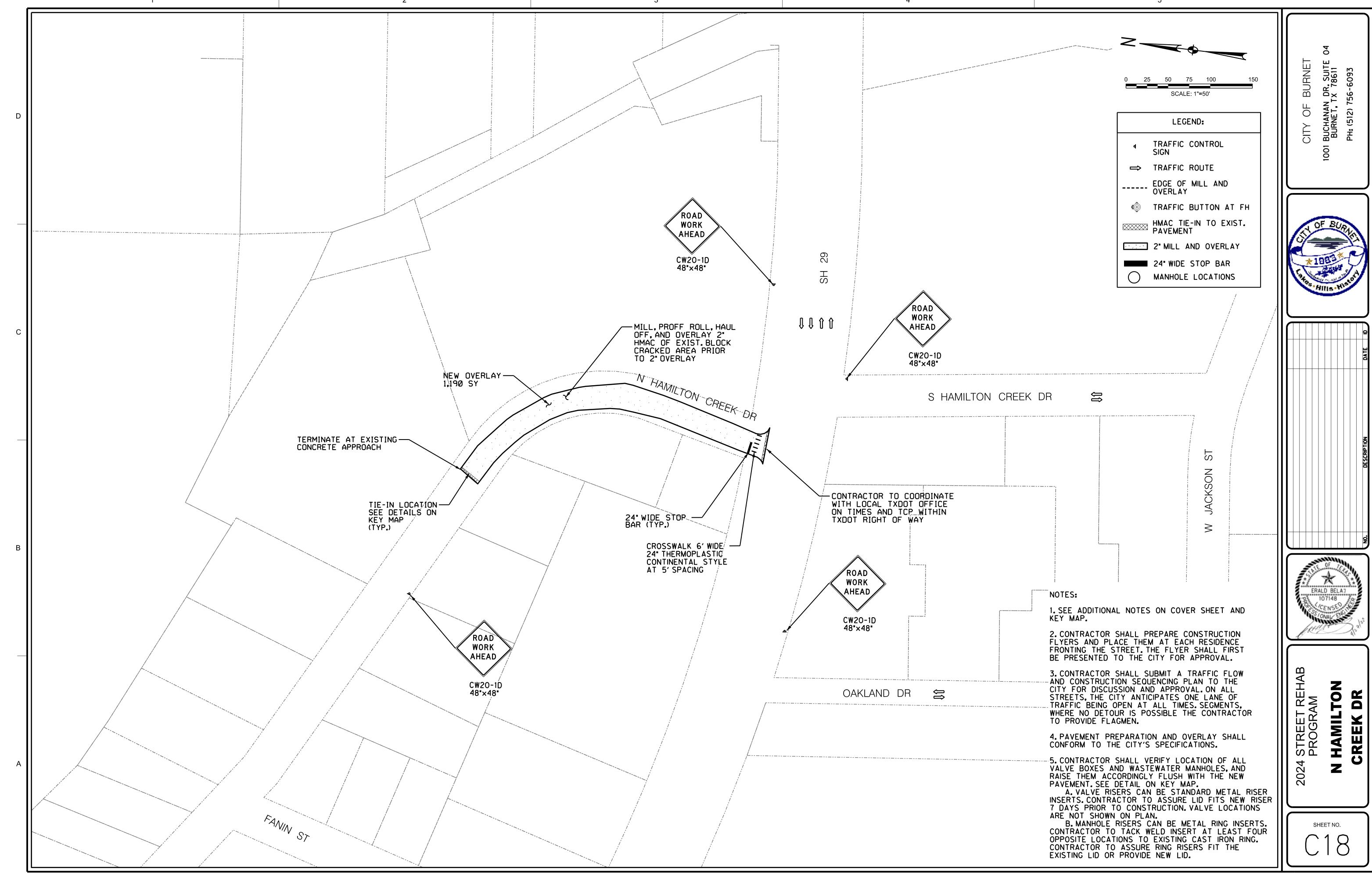


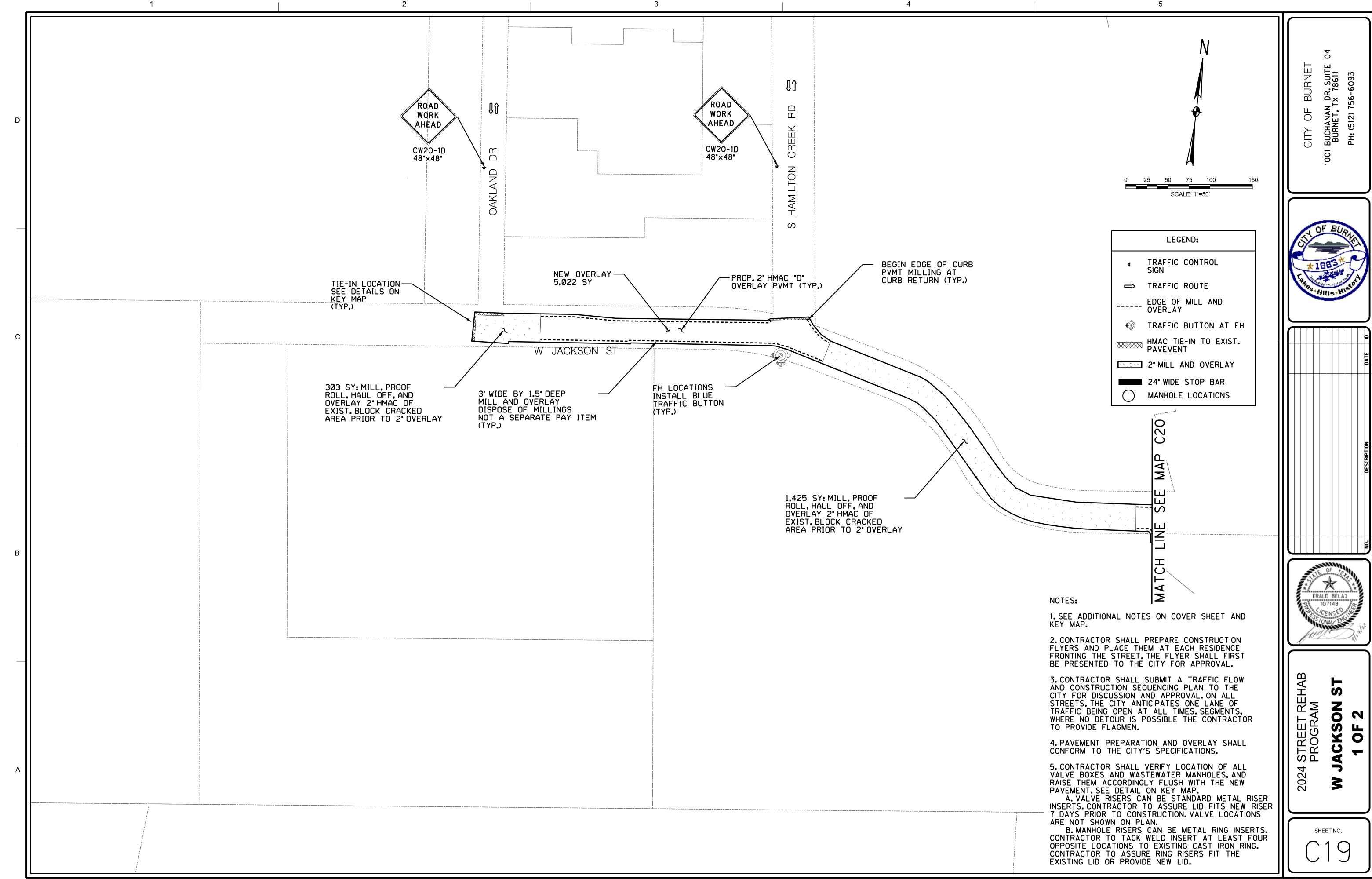




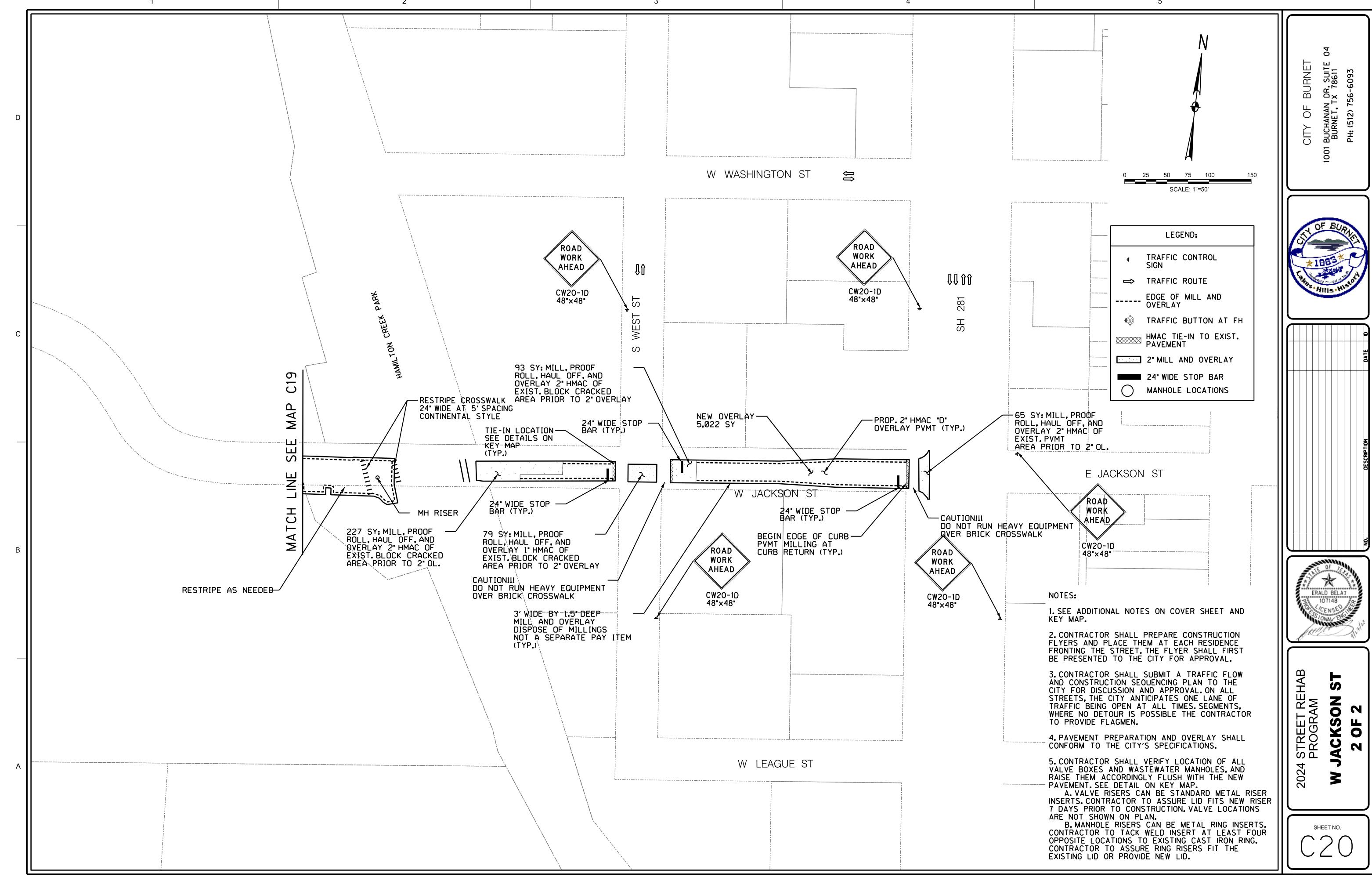


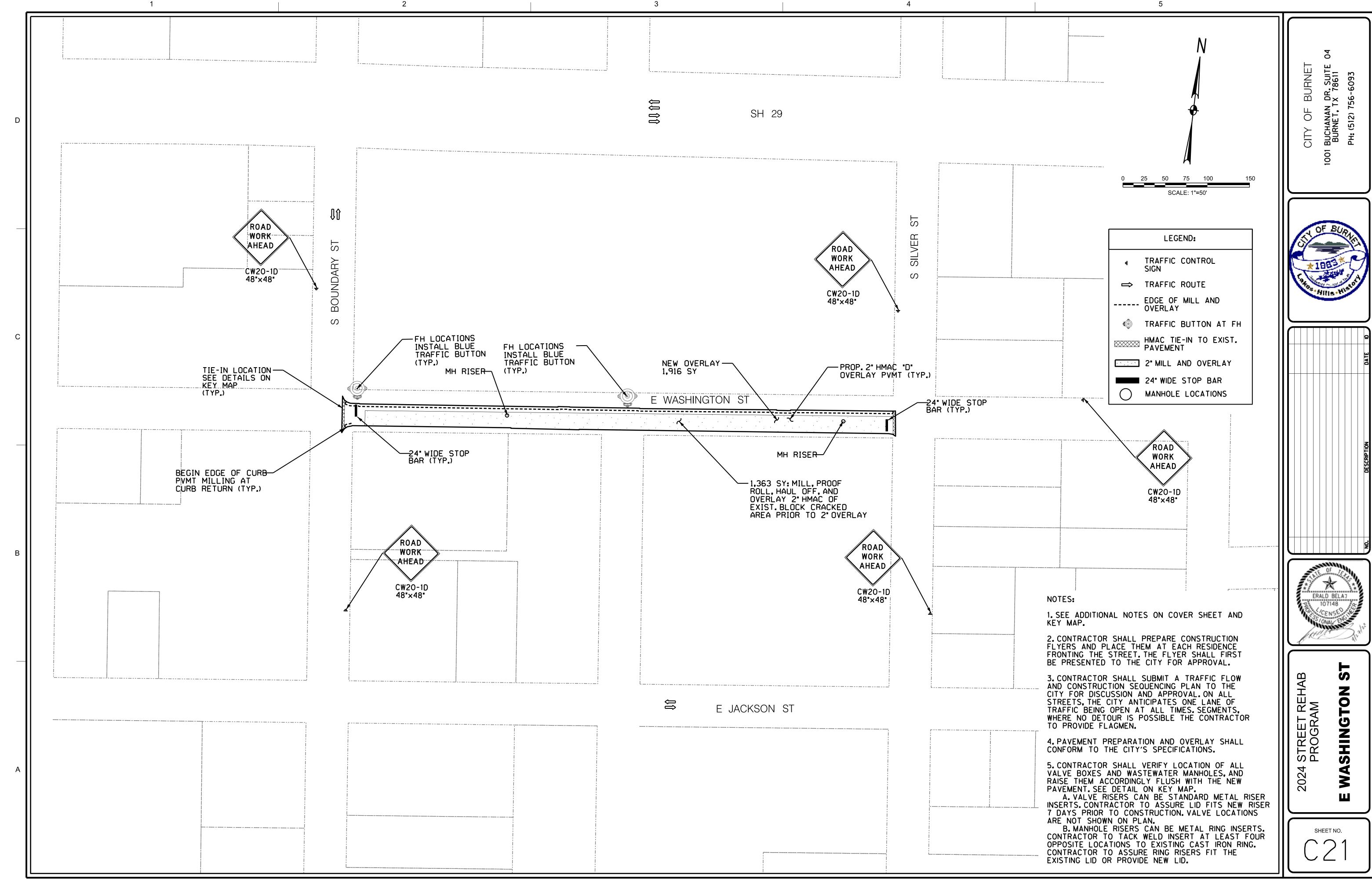


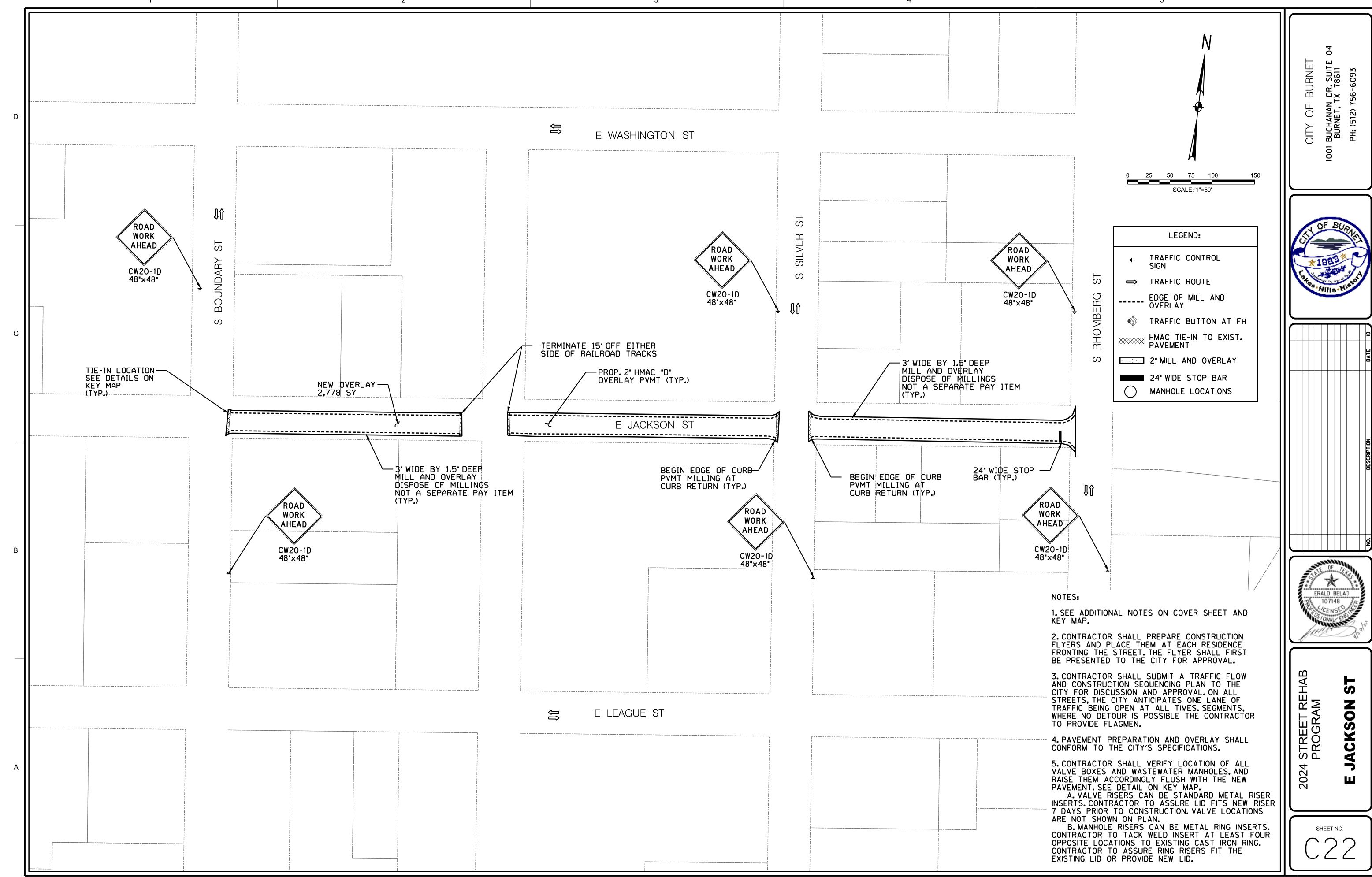


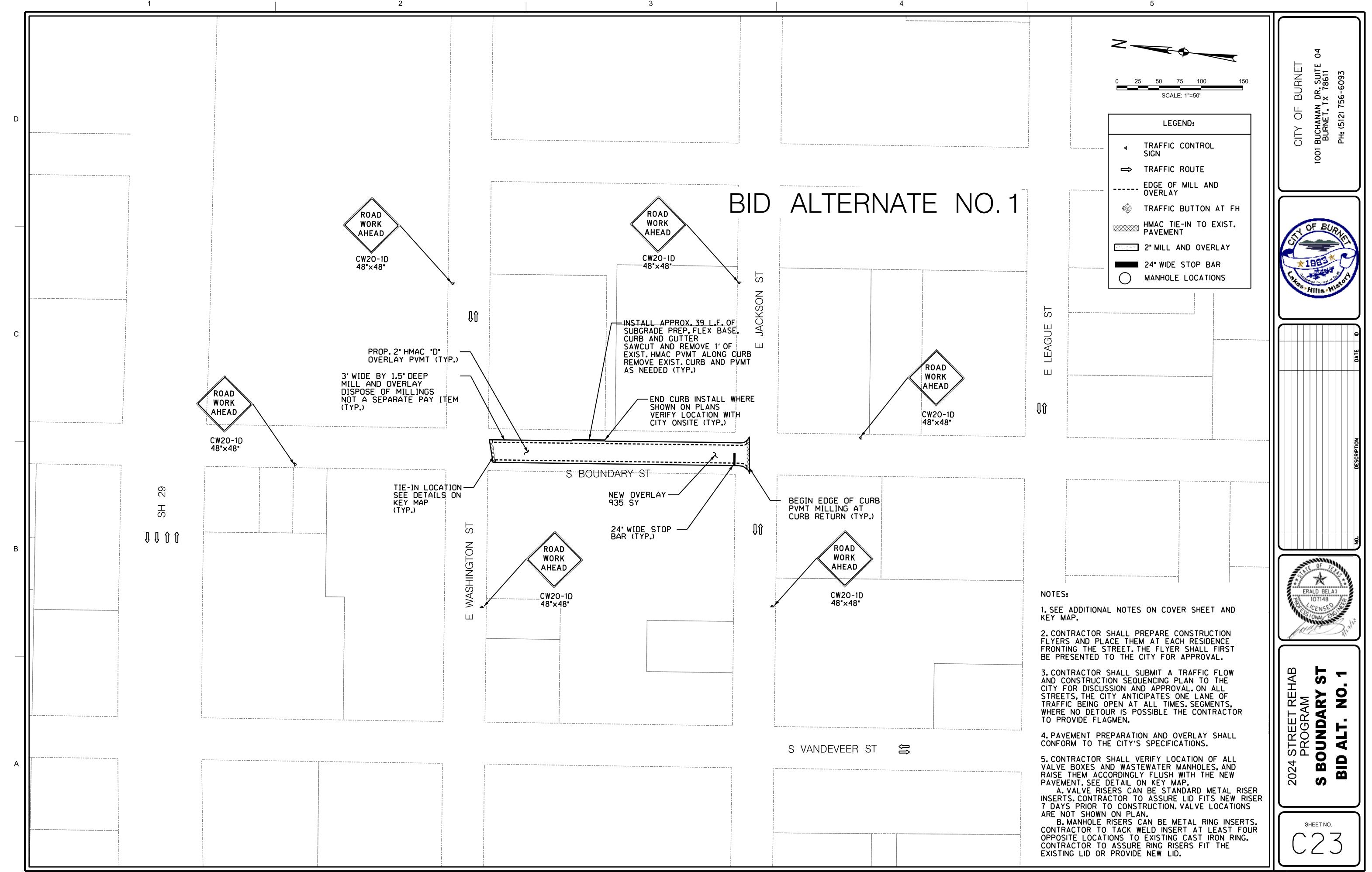


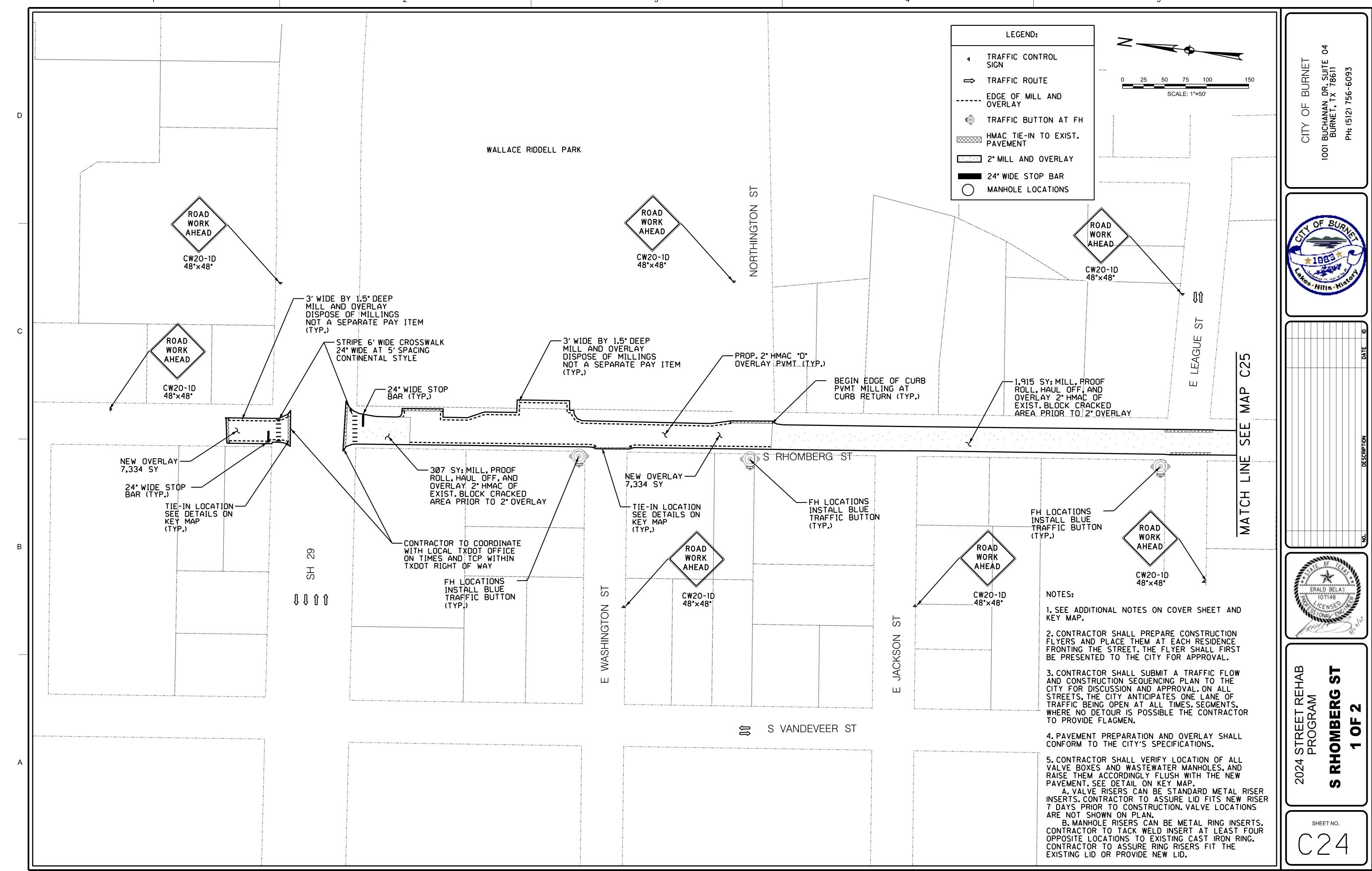
PID: CIPTR-2023H

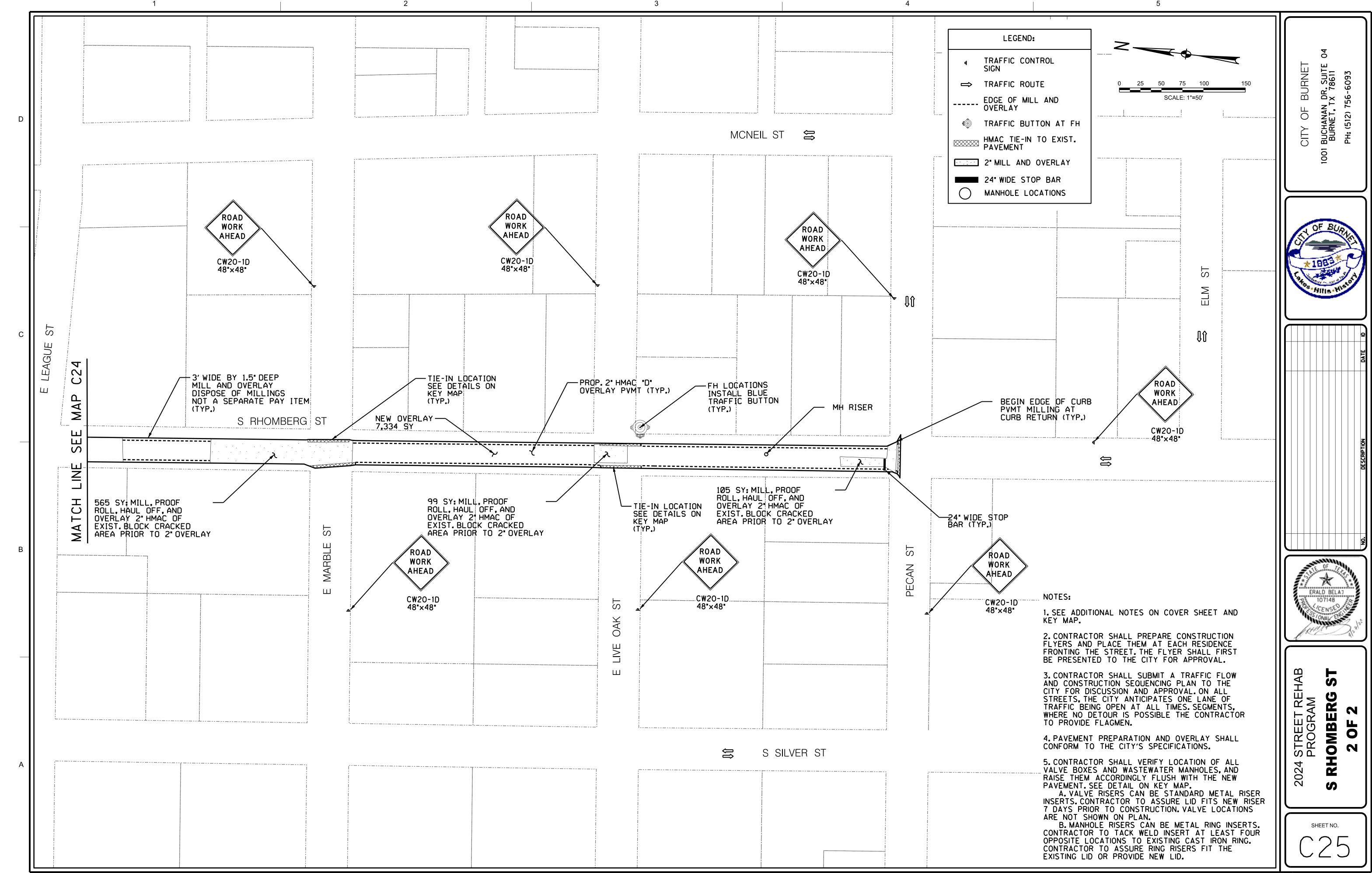


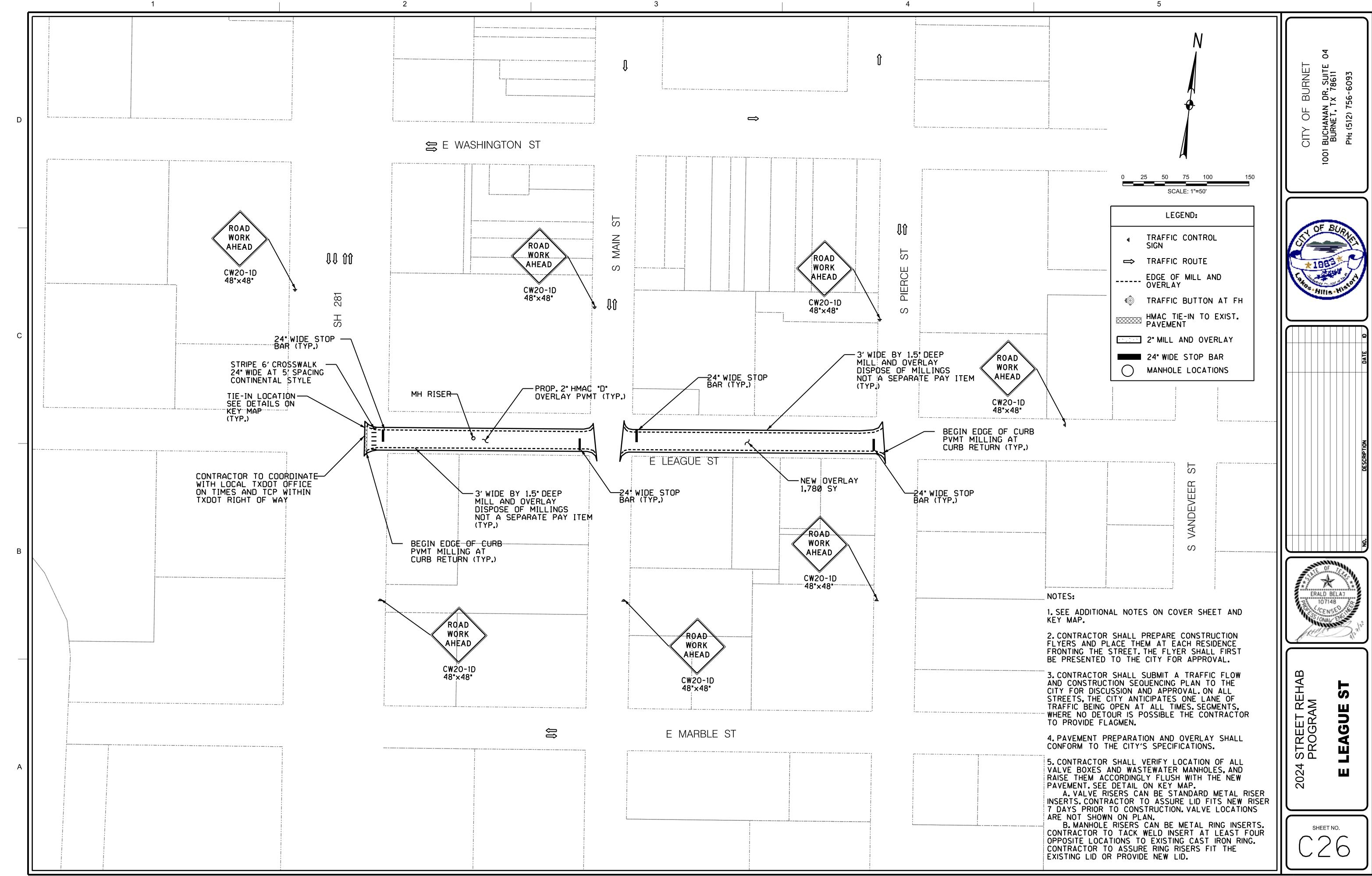


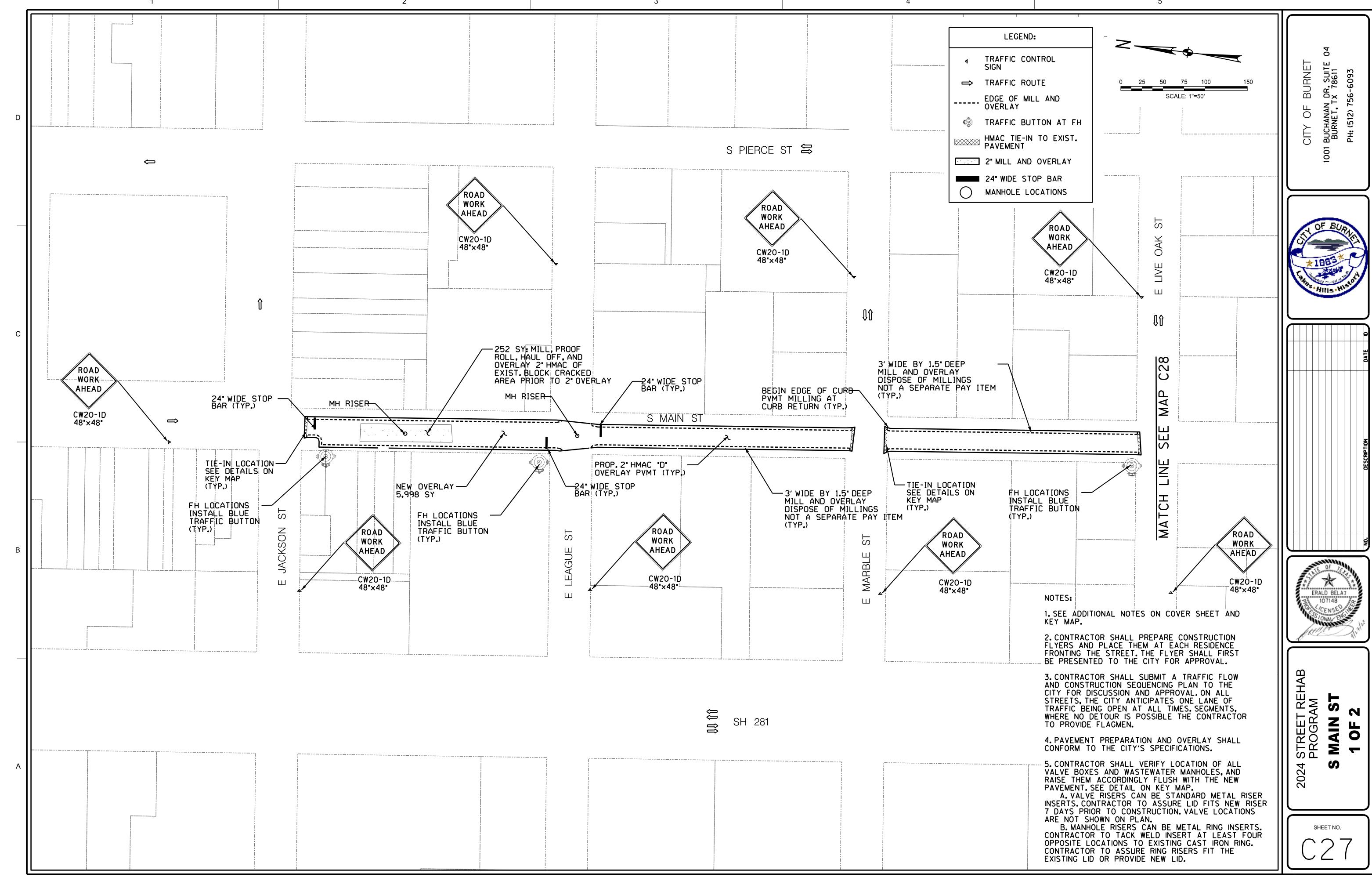


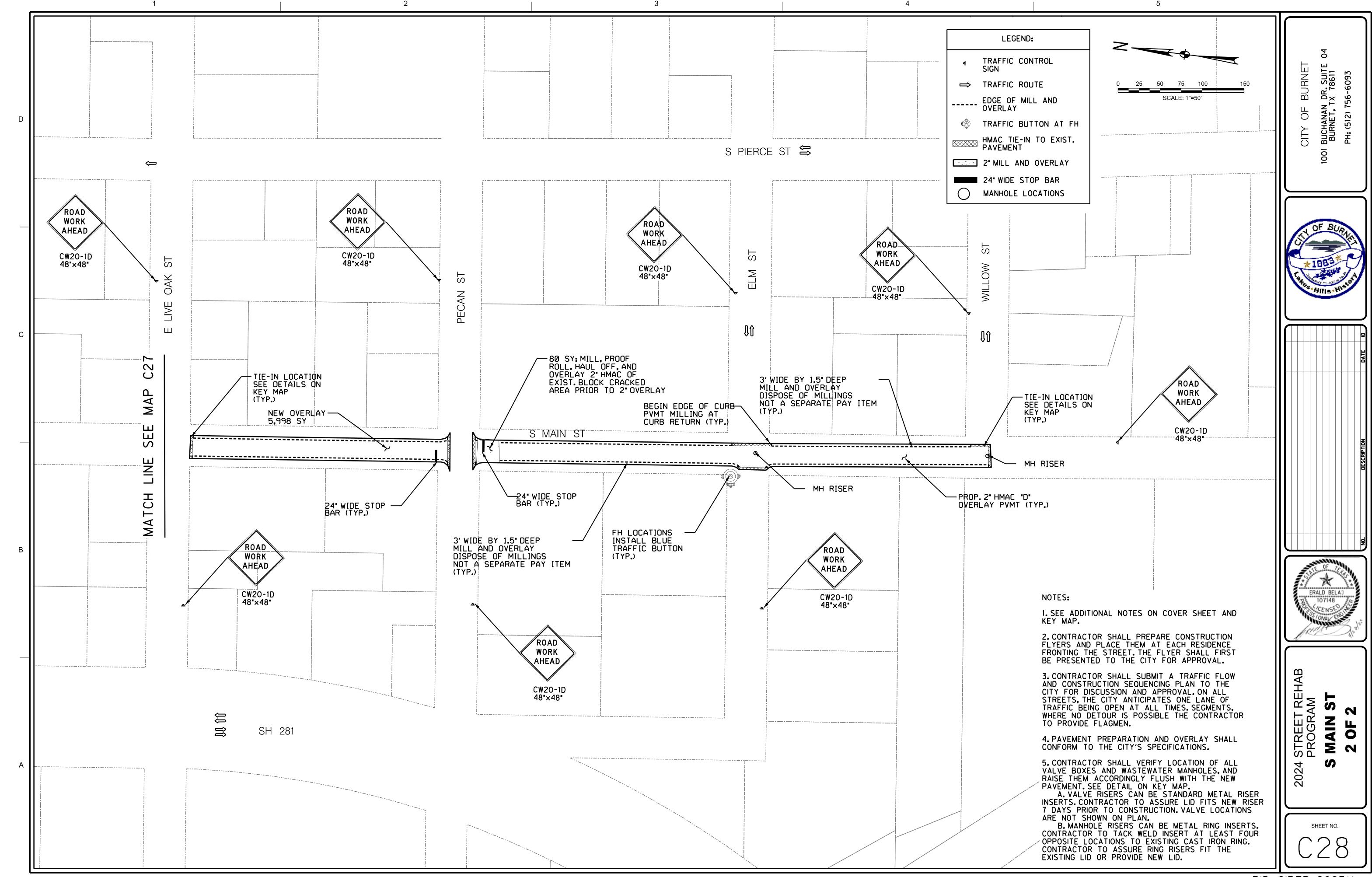


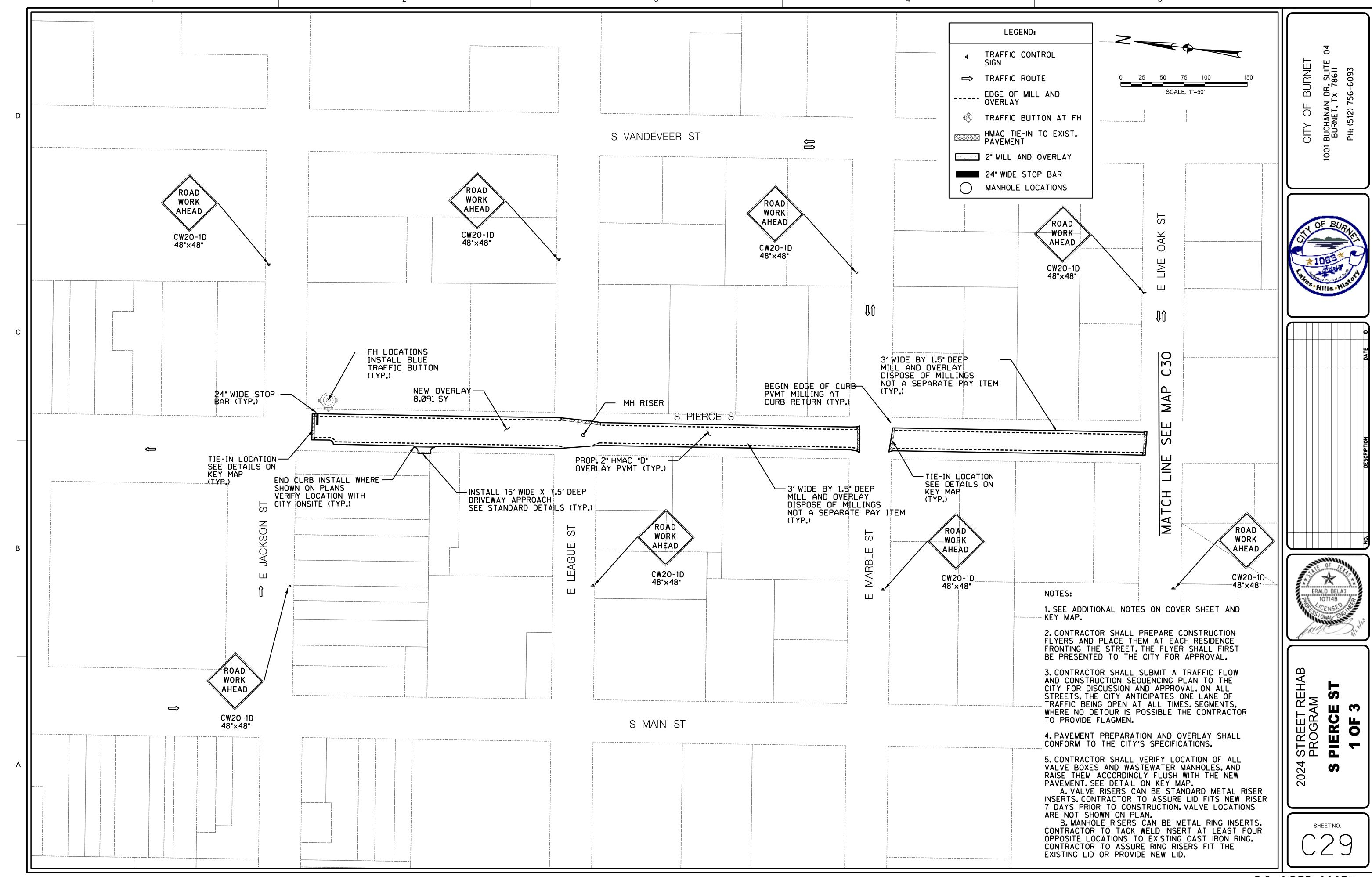


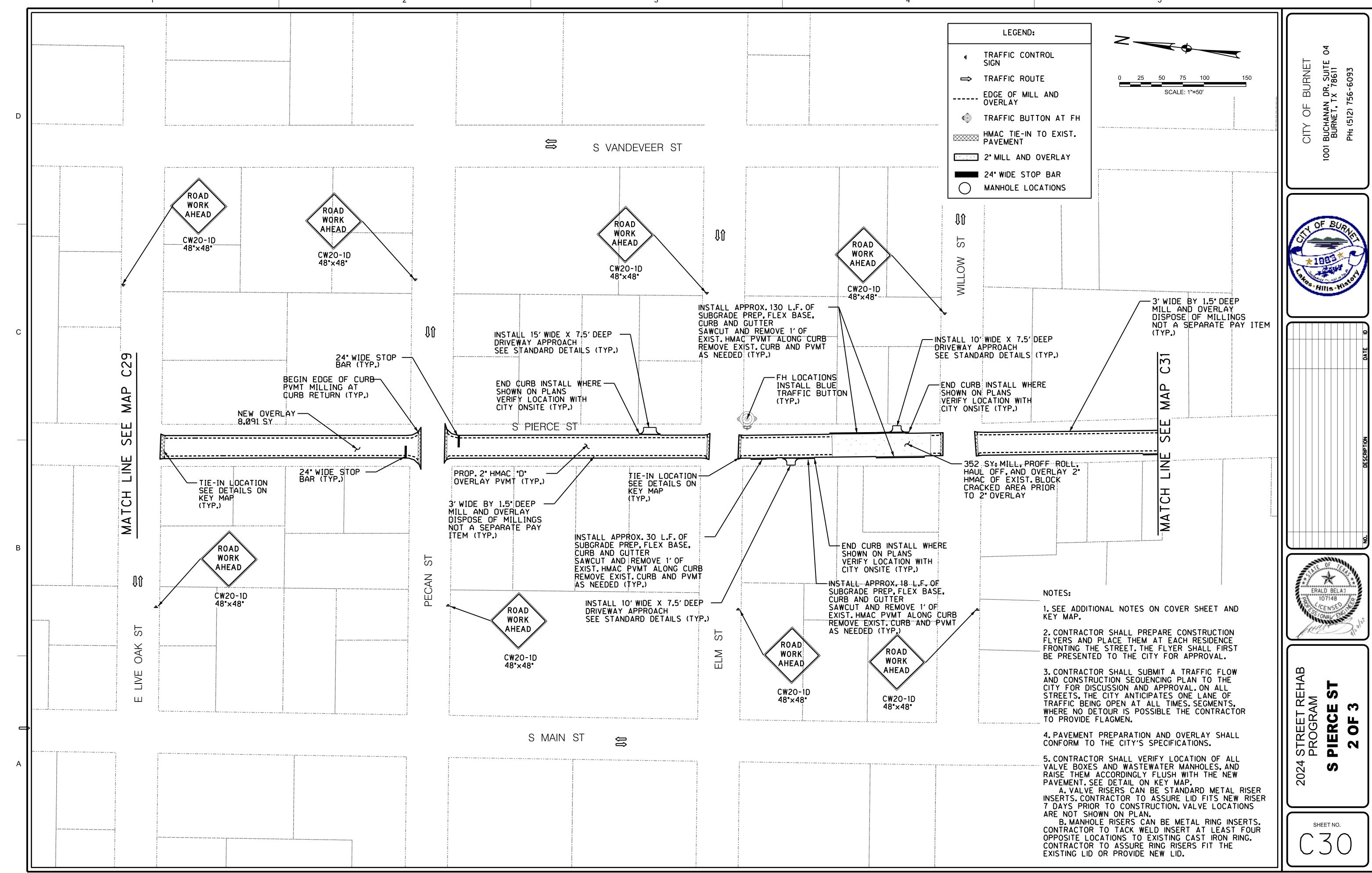


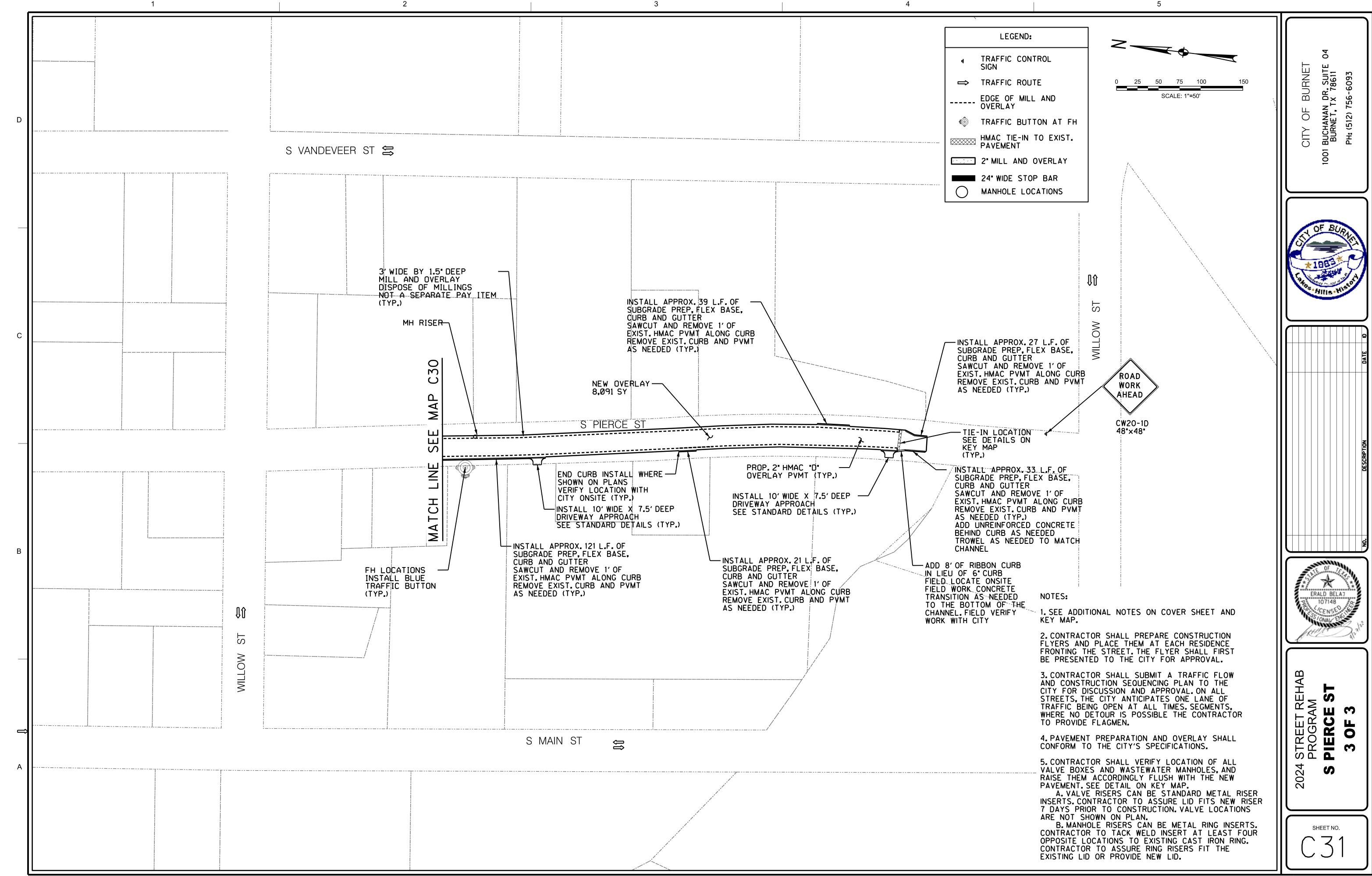


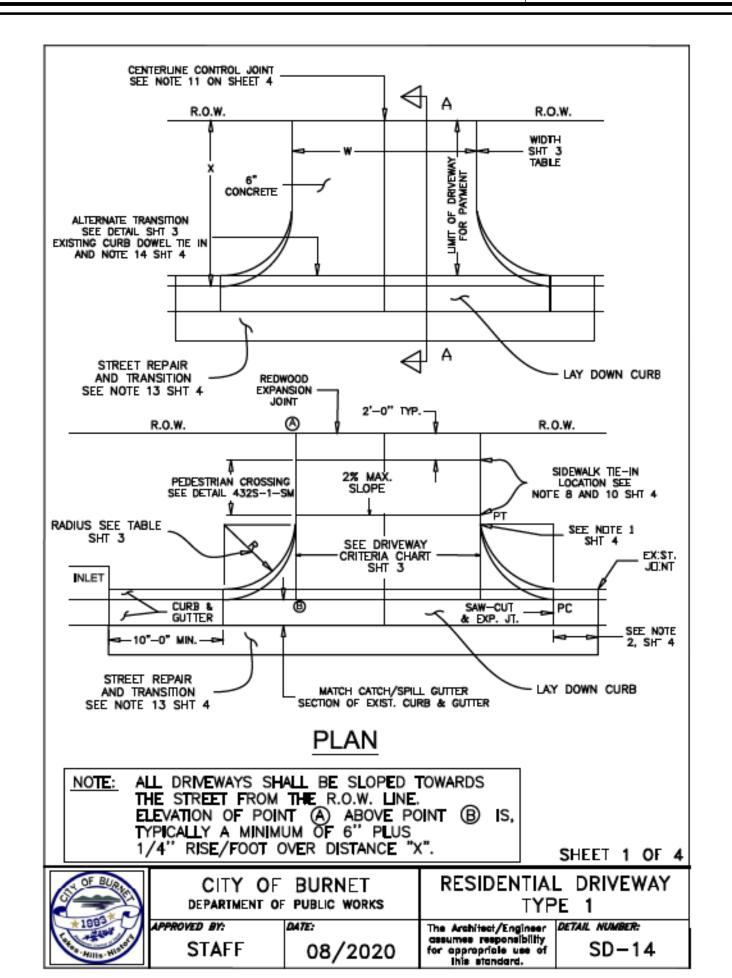


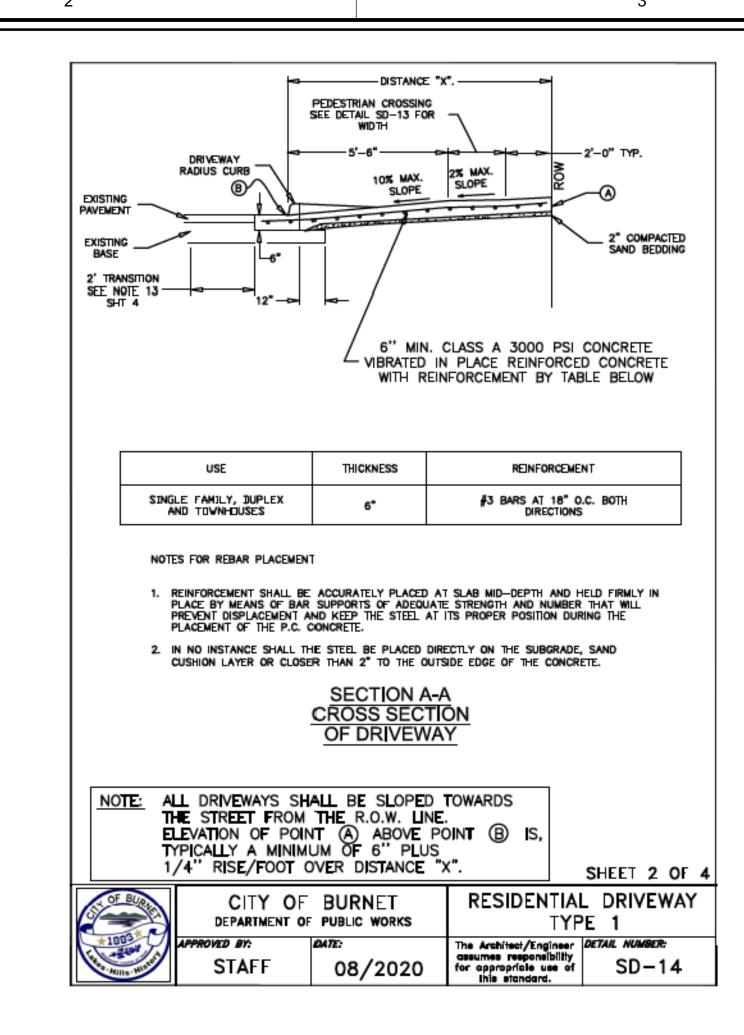


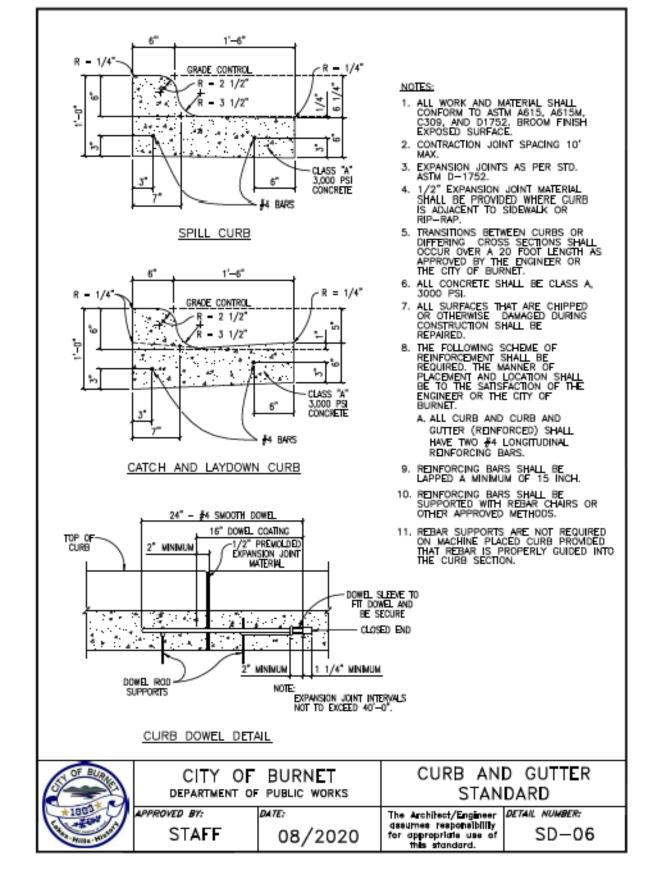














1. WHERE CURB IS INSTALLED NEXT TO PAVEMENT, THE EXISTING SUGRADE SHALL BE PROOF ROLLED PRIOR TO PLACING 8" OF FLEX BASE (MEASURED FROM GUTTER LINE). 2. THE FLEX BASE SHALL BE COMPACTED PER CITY SPECIFICATIONS, AND SHALL EXTEND 12" BEHIND THE BACK OF CURB.









STREET REHAB PROGRAM

DETAIL

SHEET NO.

PID: CIPTR-2023H

